Oklahoma Educational Indicators Program

Profiles 2009 Background & Methodologies



Education Oversight Board

Susan Field, Chairman
Patrick Gilmore, Vice-Chairman
Reed Downey
Millard House II
Sherry Labyer
Ed Petersen
Ami Shafer
Senator John W. Ford
Representative Ann Coody

Office of Accountability

Robert Buswell, Executive Director Jeff Wallace, Assistant Director Jerry (Yu-Chao) Hsieh, Database Design Analyst Dr. Lonnie Melvin, Coordinator

Prepared in Cooperation with:

Oklahoma State Department of Education Oklahoma State Regents for Higher Education Oklahoma Department of Career & Technology Education Oklahoma Office of Juvenile Affairs Oklahoma Tax Commission All Oklahoma Public Schools



Education Oversight Board / Office of Accountability

Susan Field, Chairman • Robert Buswell, Executive Director

May 24, 2010

TO THE CITIZENS OF OKLAHOMA:

It is with great pleasure that we issue "PROFILES 2009," prepared by the Office of Accountability. This series of reports is the yearly capstone for the Oklahoma Educational Indicators Program, a system set forth in the Oklahoma Educational Reform Act of 1990 (House Bill 1017) to assist you in assessing the performance of **your** public schools. "PROFILES 2009" furnishes reliable and valuable information to the public, especially parents, students, educators, lawmakers, and researchers.

"PROFILES 2009" consists of three publications, a "STATE REPORT," a "DISTRICT REPORT," and the "SCHOOL REPORT CARDS." These publications are the result of a collaborative effort headed by the Office of Accountability and include data from the following sources: the Oklahoma State Department of Education, the Oklahoma State Regents for Higher Education, the Oklahoma Department of Career and Technology Education, the Office of Juvenile Affairs, Oklahoma Tax Commission, a school survey administered directly by the Office of Accountability, as well as other sources.

The Education Oversight Board and the Office of Accountability are pleased to be your partners in education and are committed to the improvement of Oklahoma's public education system. We welcome any comments or suggestions that you may wish to offer. Please feel free to call, write, or attend one of the regularly scheduled board meetings.

Sincerely,

Susan Field


Education Oversight Board

Gusan Field.



TABLE OF CONTENTS

Oklahoma Educational Indicators Program Overview	vii
Introduction & Methodology	ix
Districts Included in this Report (Alphabetical Listing of School Districts in Volumes 1 and 2)	xi
The District Report Layout	XV
The Community Grouping Model	xvii
Explanation of Terms and Data	xix
Appendix A	A1
Index by County	D.1
Appendix B	B1
Index by Community Group	
Appendix C	C1
Breakdown of Expenditures in the Eight Areas	



OKLAHOMA EDUCATIONAL INDICATORS PROGRAM OVERVIEW

"Profiles 2009" is the fulfillment of the reporting requirement of the Oklahoma Educational Indicators Program. The Oklahoma Educational Indicators Program was established in May of 1989 with the passage of Senate Bill 183 (SB 183), also known as the Oklahoma School Testing Program Act. It was codified as Section 1210.531 of Title 70 in the Oklahoma statutes. In this action, the State Board of Education was instructed to "develop and implement a system of measures whereby the performance of public schools and school districts will be assessed and reported without undue reliance upon any single type of indicator, and whereby the public, including students and parents, may be made aware of: the proper meaning and use of any tests administered under the Oklahoma School Testing Program Act, relative accomplishments of the public schools, and of progress being achieved." Also, "the Oklahoma Educational Indicators Program shall present information for comparisons of graduation rates, dropout rates, pupilteacher ratios, and test results in the context of socioeconomic status and the finances of school districts."

In April of 1990, House Bill 1017 (HB 1017), also known as the Oklahoma Educational Reform Act, was signed into law by the Governor. The legislation was reaffirmed by a vote of the people the following year. The portions of the bill most directly affecting the Oklahoma Educational Indicators Program were codified under Oklahoma statutes Title 70, Sections 3-116 through 3-118. Section 3-118 created the Office of Accountability. Section 3-116 created the Education Oversight Board which "shall have oversight over implementation of this act (HB 1017) and shall govern the operation of the Office of Accountability." Section 3-117 provided that the Secretary of Education shall be the chief executive officer of the Office of Accountability and have executive responsibility for the Oklahoma Educational Indicators Program and the annual report required of the Education Oversight Board.

The Secretary of Education, through the Office of Accountability: (1) monitors the efforts of the public school districts to comply with the provisions of the Oklahoma Educational Reform Act and the Oklahoma School Testing Program Act; (2) identifies districts not making satisfactory progress towards compliance; (3) recommends appropriate corrective action; (4) analyzes revenues and expenditures relating to common education, giving close attention to expenditures for administrative expenses; (5) makes reports to the public concerning these matters when appropriate; and (6) submits recommendations regarding funding for education or statutory changes whenever appropriate.

In May of 1996, Section 3-116 and Section 1210.531 of Title 70 were both amended by Senate Bill 416 (SB 416), Sections 1 and 2. Section 1 provided the Education Oversight Board with full control of and responsibility for the Educational Indicators Program. Section 2 placed the Office of Accountability, its personnel, budget and expenditure of funds solely under the direction of the Education Oversight Board.



INTRODUCTION & METHODOLOGY

"Profiles 2009" consists of three components: (1) the State Report, (2) the District Report and (3) individual School Report Cards. Each component of "Profiles 2009" divides the information presented into three major reporting categories: (I) community and environment information, (II) educational program and process information, and (III) student performance information. This methodology is meant to mirror the real-world educational process. Students have a given home and community life, they attend a school with a varied make up of teachers and administrators who deliver education through different processes and programs, and finally, all of these factors come to bear on student performance.

The specific scope of each "Profiles 2009" component is as follows:

State Report: This component contains many tables, graphs, and maps, all with accompanying text, concerning state-level information for the major categories of measurement. The most recent data covers the 2008-09 school year. Wherever possible, tables and graphs will cover multiple years in order that trends may be observed. Also, national comparisons have been added based on data availability and comparability.

<u>District Report</u>: This component contains a two-page spread for each school district in the state and depicts indicator information in graphic and tabular form for the 2008-09 school year.

School Report Cards: This component includes 1,708 individual school report cards. The 2009 School Report Cards include demographic and financial information about the district and specific information about the individual school site. This information includes enrollment counts, achievement test scores, community involvement, information about teachers, and other site-specific information. Each report card also contains space for comments from the school principal. The principal is encouraged to provide information such as scores for any standardized testing conducted beyond the requirements of state law, highlights of a mission or policy that is unique to the school, and recognition of special programs or student and staff achievements. Once the principal has added his or her comments, it is required by state law that they distribute copies of the School Report Card to the parents.

Each of the three components has data organized into three major reporting categories:

- I) The <u>Community Characteristics</u> category includes community and contextual information. It features demographic data from the 2008-09 school year plus data from the most recent U.S. Census for persons residing within the boundaries of the school district as of April of 2000. In the District Report, communities have been placed into one of 16 groups based upon the number of students the district serves and based upon a socio-economic indicator. This grouping methodology allows districts to be compared to other districts serving similar communities, as well as to state averages in each of the three reporting sections.
- II) The <u>District Educational Process</u> category includes program and process information. It depicts how each school district delivers education to its students.

III) The <u>Student Performance</u> category provides a broad array of student performance information.

Each of the "Profiles 2009" components reports information using the same three categories and by design are directly comparable. For a comprehensive view of education in a given region of the state, one would start with the State Report, focus more closely by moving to the District Report, and then finally looking at the School Report Cards for information specific to each school within a given district. Each document reports information that is similar between the different levels of operation.

Regarding the gathering of data, the Office of Accountability is the secondary user of the majority of the information presented in the "Profiles 2009" reports. The Office of Accountability relies on agencies such as the Oklahoma State Department of Education, the Oklahoma State Regents for Higher Education, the Oklahoma Department of Career and Technology Education, the Oklahoma Office of Juvenile Affairs, the Oklahoma Tax Commission, and several others to supply the required information in a timely, accurate and usable fashion. The information is then combined across agencies by the Office of Accountability to generate meaningful statewide statistics regarding the educational performance of students. Consequently, the Office of Accountability does not control the methods used to collect, or the categories used to report, the majority of the data presented.

As a general rule, information is reported a year after the fact. Statistics are collected at the close of the school year, and are then verified and analyzed prior to publication. While this process is taking place, there are schools closing and others that are opening. Only those public schools that were open during the reporting period are included in the indicator reports. Finally, because most educational indicators relate to mainstream public school students, the "Profiles 2009" reports exclude information pertaining to alternative schools and special education centers (except where specifically mentioned). For these reasons, some of the statistics included may vary from those reported by the state agency/office charged with collecting the information.

When evaluating education, it is important to remember that no single score, ratio, or measurement can quantify the academic soundness of a state, district, school, or student. The various factors that contribute to the educational process must be evaluated while paying attention to their interrelationship. Complicating this is the fact that people have differing views on what comprises quality education. Some feel small schools with low student-teacher ratios are most important. Others believe facilities and course offerings have the most influence; and yet, others may only be concerned with a particular test score or budgetary expenditure. Therefore, "Profiles 2009" presents a host of meaningful educational statistics, and readers are free to evaluate educational entities based on the factors they feel are most important in the educational process.

DISTRICTS INCLUDED IN THIS REPORT

There were 534 individual districts in Oklahoma during the 2008-09 school year. For this reason, the District Report has been divided into two volumes, Volume 1 reports on districts in counties Adair through Lincoln and Volume 2 reports on those in counties Logan through Woodward. The following tables display the districts in each volume alphabetically followed by the page number on which the report appears.

ALPHABETICAL LISTING OF SCHOOL DISTRICTS IN VOLUME 1 of 2

District	Page	District	Page	District	Page
ACHILLE	35	CALVIN	199	ELK CITY	27
AGRA	261	CAMERON	246	ELMORE CITY-PERNELL	165
ALEX	173	CANEY	17	ENID	160
ALLEN-BOWDEN	122	CANTON	31	ERICK	28
ALTUS	205	CARNEGIE	46	FANSHAWE	247
AMBER-POCASSET	174	CARNEY	262	FARGO	154
ANADARKO	43	CASHION	230	FARRIS	18
ARAPAHO-BUTLER	137	CAVE SPRINGS	2	FELT	92
ARDMORE	64	CEMENT	47	FLETCHER	108
ARKOMA	244	CHANDLER	263	FLOWER MOUND	109
ARNETT	153	CHATTANOOGA	106	FORGAN	25
ATOKA	16	CHEROKEE	14	FORT COBB-BROXTON	49
BALKO	23	CHICKASHA	176	FORT TOWSON	85
BANNER	54	CHISHOLM	157	FOX	66
BEAVER	24	CLEORA	141	FRIEND	177
BELL	1	CLINTON	138	GAGE	155
BENNINGTON	36	COALGATE	101	GARBER	161
BIG PASTURE	114	COLBERT	39	GEARY	32
BINGER-ONEY	44	COLCORD	142	GERONIMO	110
BISHOP	104	COLEMAN	215	GOODLAND	86
BLACKWELL	222	COTTONWOOD	102	GRACEMONT	50
BLAIR	206	COVINGTON-DOUGLAS	158	GRAND VIEW	74
BLUEJACKET	117	CYRIL	48	GRANITE	189
BOISE CITY	91	DAHLONEGAH	3	GRANT	87
BOKOSHE	245	DARLINGTON	56	GREASY	4
BOONE-APACHE	45	DAVENPORT	264	GROVE	143
BOSWELL	84	DEER CREEK-LAMONT	185	GYPSY	126
BRAMAN	223	DEPEW	124	HARMONY	19
BRIDGE CREEK	175	DICKSON	65	HEALDTON	67
BRIGGS	73	DOVER	231	HEAVENER	248
BRISTOW	123	DRUMMOND	159	HENNESSEY	232
BUFFALO	192	DRUMRIGHT	125	HINTON	51
BUFFALO VALLEY	240	DUKE	207	HOBART	236
BURLINGTON	13	DURANT	40	HODGEN	249
CACHE	105	DUSTIN	200	HOLDENVILLE	201
CADDO	37	EL RENO	57	HOLLIS	191
CALERA	38	ELDORADO	208	HOWE	250
CALUMET	55	ELGIN	107	HUGO	88

District	Page	District	Page	District	Page
HULBERT	75	MOSS	202	SILO	42
HYDRO-EAKLY	52	MOUNDS	132	SKELLY	8
INDIAHOMA	111	MOUNTAIN VIEW-GOTEBO	238	SNYDER	239
JAY	144	MUSTANG	59	SOPER	89
KANSAS	145	NAVAJO	209	SPIRO	257
KAW CITY (Closed)	224	NEWKIRK	226	SPRINGER	70
KELLYVILLE	127	NINNEKAH	180	STERLING	113
KENWOOD	146	NOBLE	98	STIGLER	197
KEOTA	194	NORMAN	99	STILWELL	9
KETCHUM	118	NORWOOD	78	STRATFORD	170
KEYES	93	OAKS-MISSION	149	STRINGTOWN	21
KEYS	76	OILTON	133	STROUD	267
KIEFER	128	OKARCHE	235	STUART	203
KILDARE	225	OKEENE	33	SWINK	90
KINGFISHER	233	OLIVE	134	TAHLEQUAH	81
KINTA	195	OLUSTEE	210	TALIHINA	258
KREMLIN-HILLSDALE	162	PANAMA	253	TALOGA	151
LANE	20	PANOLA	241	TEMPLE	115
LAVERNE	193	PAOLI	168	TENKILLER	82
LAWTON	112	PAULS VALLEY	169	TERRAL	213
LEACH	147	PEAVINE	6	THOMAS-FAY-CUSTER	139
LeFLORE	251	PECKHAM	227	TIMBERLAKE	15
LEXINGTON	95	PEGGS	79	TISHOMINGO	220
LINDSAY	166	PIEDMONT	60	TONKAWA	229
LITTLE AXE	96	PIONEER	181	TUPELO	103
LOMEGA	234	PIONEER-PLEASANT VALE	163	TURPIN	26
LONE GROVE	68	PLAINVIEW	69	TUSHKA	22
LONE STAR	129	PLAINVIEW	94	TUTTLE	183
LONE WOLF	237	POCOLA	254	UNION CITY	62
LOOKEBA SICKLES	53	PONCA CITY	228	VERDEN	184
LOWREY	77	POND CREEK-HUNTER	187	VICI	152
MANGUM	190	POTEAU	255	VINITA	119
MANNFORD	130	PRAGUE	266	WAKITA	188
MANNSVILLE	216	PRETTY WATER	135	WALTERS	116
MAPLE	58	RAVIA	219	WAPANUCKA	221
MARYETTA	5	RED OAK	242	WATONGA	34
MAYSVILLE	167	RINGLING	211	WATTS	10
McCURTAIN	196	RIVERSIDE	61	WAUKOMIS	164
MEDFORD	186	ROBIN HILL	100	WAURIKA	214
MEEKER	265	ROCK CREEK	41	WEATHERFORD	140
MERRITT	29	ROCKY MOUNTAIN	7	WELCH	120
MIDDLEBERG	178	RUSH SPRINGS	182	WELLSTON	268
MILBURN	217	RYAN	212	WESTVILLE	11
MILFAY	131	SAPULPA	136	WETUMKA	204
MILL CREEK	218	SAYRE	30	WHITE OAK	121
MINCO	179	SEILING	150	WHITE ROCK	269
MONROE	252	SHADY GROVE	80	WHITEBEAD	171
MOORE	97	SHADY POINT	256	WHITEFIELD	198
MOSELEY	148	SHATTUCK	156	WHITESBORO	259
	1.0		155		237

District	Page	District	Page	District	Page
WILBURTON	243	WOODALL	83	ZANEIS	72
WILSON	71	WYNNEWOOD	172	ZION	12
WISTER	260	YUKON	63		

ALPHABETICAL LISTING OF SCHOOL DISTRICTS IN VOLUME 2 of 2

District	Page	District	Page	District	Page
ADA	414	CENTRAL HIGH	481	FOYIL	451
ADAIR	284	CHECOTAH	313	FREDERICK	498
AFTON	382	CHELSEA	449	FREEDOM	529
ALBION	436	CHEYENNE	443	FRINK-CHAMBERS	402
ALINE-CLEO	278	CHOCTAW/NICOMA PARK	347	FRONTIER	333
ALLEN	415	CHOUTEAU-MAZIE	285	GANS	471
ALVA	528	CIMARRON	279	GLENCOE	394
ANDERSON	370	CLAREMORE	450	GLENPOOL	505
ANTLERS	437	CLAYTON	438	GLOVER	304
ASHER	422	CLEVELAND	390	GOODWELL	488
AVANT	371	COLLINSVILLE	504	GORE	472
BARNSDALL	372	COMANCHE	482	GRAHAM	341
BARTLESVILLE	519	COMMERCE	383	GRANDFIELD	499
BATTIEST	299	COPAN	521	GRANDVIEW	485
BEARDEN	339	CORDELL	525	GREENVILLE	274
BEGGS	361	COWETA	515	GROVE	426
BELFONTE	468	COYLE	270	GUTHRIE	272
BERRYHILL	501	CRESCENT	271	GUYMON	489
BETHANY	346	CROOKED OAK	348	HAILEYVILLE	403
BETHEL	423	CROWDER	401	HAMMON	444
BILLINGS	332	CRUTCHO	349	HANNA	315
BIXBY	502	CUSHING	393	HARDESTY	490
BLANCHARD	292	DALE	424	HARRAH	352
BOLEY	340	DAVIDSON	497	HARTSHORNE	404
BOWLEGS	457	DAVIS	319	HASKELL	324
BOWRING	373	DEER CREEK	350	HAWORTH	305
BOYNTON-MOTON	321	DENISON	301	HAYWOOD	405
BRAGGS	322	DEWAR	362	HENRYETTA	363
BRAY-DOYLE	480	DEWEY	522	HILLDALE	325
BROKEN ARROW	503	DIBBLE	294	HOLLY CREEK	306
BROKEN BOW	300	DUNCAN	483	HOMINY	374
BRUSHY	469	EAGLETOWN	302	HOOKER	491
BURNS FLAT-DILL CITY	523	EARLSBORO	425	IDABEL	307
BUTNER	458	EDMOND	351	INDIANOLA	406
BYARS	293	EMPIRE	484	INOLA	452
BYNG	416	EUFAULA	314	JENKS	506
CANADIAN	400	FAIRLAND	384	JENNINGS	391
CANEY VALLEY	520	FAIRVIEW	280	JONES	353
CANUTE	524	FOREST GROVE	303	JUSTICE	459
CATOOSA	448	FORT GIBSON	323	JUSTUS-TIAWAH	453
CENTRAL	470	FORT SUPPLY	531	KEYSTONE	507

NINGSTON 282	District	Page	District	Page	District	Page
KONAWA 460 OWASSO 509 STRAIGHT 493 KREBS 408 PADEN 344 STROTHER 465 LATTA 417 PAWHUSKA 377 SULPHUR 320 LEEDEY 445 PAWNEE 392 SWEETWATER 447 LIBERTY 473 PERKINS-TRYON 396 TANNEHILL 413 LIBERTY 508 PERRY 335 TECUMSEH 434 LOCUST GROVE 286 PICHER-CARDIN (Closed) 386 TEXHOMA 494 LUKFATA 308 PICKETT-CENTER 418 THACKERVILLE 276 LUTHER 354 PITISBURG 410 TIPTON 500 MACOMB 427 PLEASANT GROVE 462 TURKER VILLE 276 MARILL 233 PLEASANT GROVE 462 TURNER 227 MARILL 243 TURNER 227 70RUM MARILL 243 PURCELL 252 TURNER <t< td=""><td>KINGSTON</td><td>282</td><td>OSAGE</td><td>287</td><td>STILLWATER</td><td>398</td></t<>	KINGSTON	282	OSAGE	287	STILLWATER	398
RREBS	KIOWA	407	OSAGE HILLS	376	STONEWALL	420
LATTA	KONAWA	460	OWASSO	509	STRAIGHT	493
LEEDEY	KREBS	408	PADEN	344	STROTHER	465
LIBERTY 473 PERKINS-TRYON 396 TANNEHILL 413 LIBERTY 508 PERRY 335 TECUMSEH 434 LOCUST GROVE 286 PICHER-CARDIN (Closed) 386 TEXHOMA 494 LUKRATA 308 PICKERT-CENTER 418 THACKERVILLE 276 LUTHER 354 PITTSBURG 410 TIPTON 500 MACOMB 427 PILEASANT GROVE 431 TULSA 513 MADIL 283 PLEASANT GROVE 462 TURREY FORD 388 MARIECTTY 474 PORTER CONSOLIDATED 517 TURNER FORD 388 MARIECTY 474 PORTER CONSOLIDATED 517 TURREY FORD 388 MARIECTY 474 PORTER CONSOLIDATED 517 TURNEY FORD 388 MARIECTY 474 PORTER CONSOLIDATED 517 TURREY FORD 388 MARIEWA 486 PRESTON 366 TWIN HILLS 368 MASON	LATTA	417	PAWHUSKA	377	SULPHUR	320
LIBERTY	LEEDEY	445	PAWNEE	392	SWEETWATER	447
LOCUST GROVE	LIBERTY	473	PERKINS-TRYON	396	TANNEHILL	413
LUKFATA 308 PICKETT-CENTER 418 THACKERVILLE 276 LUTHER 354 PITTSBURG 410 TIPTON 500 MACOMB 427 PLEASANT GROVE 431 TULSA 513 MADILI 283 PLEASANT GROVE 462 TURKEY FORD 388 MARBLE CITY 474 PORTER CONSOLIDATED 517 TURNER 277 MARILOW 486 PRESTON 366 TWIN HILLS 368 MASON 342 PRUE 378 TYRONE 495 MAUD 428 PRYOR 288 UNION 514 McCORD 375 PUTNAM CITY 359 VANOSS 421 McLOUD 429 QUAPAW 387 VARNUM 466 MIAMI 385 QUINTON 411 VERDIGRIS 456 MIDWAY 316 RATTAN 441 VERDIGRIS 456 MIDWEST CITY-DEL CITY 355 REYDON 446 VIAN	LIBERTY	508	PERRY	335	TECUMSEH	434
LUTHER 354 PITSBURG 410 TIPTON 500 MACOMB 427 PLEASANT GROVE 462 TURKEY FORD 388 MADILL 283 PLEASANT GROVE 462 TURKEY FORD 388 MARBLE CITY 474 PORTER CONSOLIDATED 517 TURNER 277 MARICTA 275 PORUM 328 TUSKAHOMA 442 MARLOW 486 PRESTON 366 TWIN HILLS 368 MASON 342 PRUE 378 TYRONE 495 MAUD 428 PRYOR 288 UNION 514 McALESTER 409 PURCELI. 296 VALIJANT 310 McLOUD 429 QUAPAW 387 VARNUM 466 MIAMI 385 QUINTON 411 VELMA-ALMA 487 MIDWEST CITY-DEL CITY 355 REYDON 446 VIAN 479 MILLWOOD 356 RINGWOOD 281 WAGONER <td>LOCUST GROVE</td> <td>286</td> <td>PICHER-CARDIN (Closed)</td> <td>386</td> <td>TEXHOMA</td> <td>494</td>	LOCUST GROVE	286	PICHER-CARDIN (Closed)	386	TEXHOMA	494
MACOMB 427 PLEASANT GROVE 431 TULSA 513 MADILL 283 PLEASANT GROVE 462 TURKEY FORD 388 MARBLE CITY 474 PORTER CONSOLIDATED 517 TURNER 277 MARIETTA 275 PORUM 328 TUSKAHOMA 442 MARLOW 486 PRESTON 366 TWIN HILLS 368 MASON 342 PRUE 378 TYRONE 495 MAUD 428 PRYOR 288 UNION 514 McCORD 375 PUTRAM CITY 359 VANOSS 421 McLOUD 429 QUAPAW 387 VARNUM 466 MIAMI 385 QUINTON 411 VELMA-ALMA 487 MIDWAY 316 RATTAN 441 VERDIGRIS 456 MIDWEST CITY-DEL CITY 355 REYDON 446 VIAN 479 MILLWOOD 356 RINGWOOD 281 WAGONER	LUKFATA	308	PICKETT-CENTER	418	THACKERVILLE	276
MADILL 283 PLEASANT GROVE 462 TURKEY FORD 388 MARBLE CITY 474 PORTER CONSOLIDATED 517 TURNER 277 MARICW 486 PRESTON 366 TWIN HILLS 368 MASON 342 PRUE 378 TYRONE 495 MAUD 428 PRYOR 288 UNION 514 McALESTER 409 PURCELL 296 VALLIANT 310 McCORD 375 PUTNAM CITY 359 VANOSS 421 McLOUD 429 QUAPAW 387 VARNUM 466 MIAMI 385 QUINTON 411 VELNA-ALMA 487 MIDWAY 316 RATTAN 441 VERDIGRIS 456 MILLWOOD 356 RINGWOOD 281 WAGONER 518 MOFFETT 475 RIPLEY 397 WAINWRIGHT 329 MORRIS 364 ROLAND 477 WARNER 330<	LUTHER	354	PITTSBURG	410	TIPTON	500
MARBLE CITY 474 PORTER CONSOLIDATED 517 TURNER 277 MARIETTA 275 PORUM 328 TUSKAHOMA 442 MARLOW 486 PRESTON 366 TUSKHOMA 495 MASON 342 PRUE 378 TYRONE 495 MALD 428 PRYOR 288 UNION 514 McCORD 375 PUTNAM CITY 359 VANOSS 421 McLOUD 429 QUAPAW 387 VARNUM 466 MIAMI 385 QUINTON 411 VELM-ALMA 487 MIDWAY 316 RATTAN 441 VERDIGRIS 456 MIDWEST CITY-DEL CITY 355 REYDON 446 VIAN 479 MILLWOOD 356 RINGWOD 281 WAGONER 518 MOFFETT 475 RIPLEY 397 WAINWRIGHT 329 MORRIS 364 ROLAND 477 WARNER 330	MACOMB	427	PLEASANT GROVE	431	TULSA	513
MARIETTA 275 PORUM 328 TUSKAHOMA 442 MARLOW 486 PRESTON 366 TWIN HILLS 368 MASON 342 PRUE 378 TYRONE 495 MAUD 428 PRYOR 288 UNION 514 MeALD 428 PRYOR 288 UNION 514 MEALD 296 VALLIANT 310 310 McCORD 375 PUTNAM CITY 359 VANOSS 421 McLOUD 429 QUAPAW 387 VARNUM 466 MIAMI 385 QUINTON 411 VELM-A-LIMA 487 MIDWAY 316 RATTAN 441 VERDIGRIS 456 MIDWEST CITY-DEL CITY 355 REYDON 446 VIAN 479 MILLWOOD 356 RINGWOOD 281 WAGONER 518 MOFETT 475 RIPLEY 397 WAINWIGHT 329 MOORELAND </td <td>MADILL</td> <td>283</td> <td>PLEASANT GROVE</td> <td>462</td> <td>TURKEY FORD</td> <td>388</td>	MADILL	283	PLEASANT GROVE	462	TURKEY FORD	388
MARLOW 486 PRESTON 366 TWIN HILLS 368 MASON 342 PRUE 378 TYRONE 495 MAUD 428 PRYOR 288 UNION 514 McALESTER 409 PURCELL 296 VALLIANT 310 McCORD 375 PUTNAM CITY 359 VANOSS 421 McLOUD 429 QUAPAW 387 VARNUM 466 MIAMI 385 QUINTON 411 VELMA-ALMA 487 MIDWAY 316 RATTAN 441 VERDIGRIS 456 MILLWOOD 356 RINGWOOD 231 WAGONER 518 MOFFETT 475 RIPLEY 397 WAINWIGHT 329	MARBLE CITY	474	PORTER CONSOLIDATED	517	TURNER	277
MASON 342 PRUE 378 TYRONE 495 MAUD 428 PRYOR 288 UNION 514 McALESTER 409 PURCELL 296 VALIANT 310 McCORD 375 PUTNAM CITY 359 VANOSS 421 McLOUD 429 QUAPAW 387 VARNUM 466 MIAMI 385 QUINTON 411 VERM-A-LMA 487 MIDWAY 316 RATTAN 441 VERDIGRIS 456 MIDWEST CITY-DEL CITY 355 REYDON 446 VIAN 479 MILLWOOD 356 RINGWOOD 281 WAGONER 518 MOFFETT 475 RIPLEY 397 WANNEIGHT 329 MORRIS 364 ROLAND 477 WARNER 330 MORRISON 334 RYAL 317 WASHITA HEIGHTS 527 MULDROW 476 SALLISAW 478 WATSON 311 <td>MARIETTA</td> <td>275</td> <td>PORUM</td> <td>328</td> <td>TUSKAHOMA</td> <td>442</td>	MARIETTA	275	PORUM	328	TUSKAHOMA	442
MAUD 428 PRYOR 288 UNION 514 McALESTER 409 PURCELL 296 VALLIANT 310 McCORD 375 PUTNAM CITY 359 VANOSS 421 McLOUD 429 QUAPAW 387 VARNUM 466 MIAMI 385 QUINTON 411 VELMA-ALMA 487 MIDWAY 316 RATTAN 441 VERDIGRIS 456 MIDWEST CITY-DEL CITY 355 REYDON 446 VIAN 479 MILLWOOD 356 RINGWOOD 281 WAGONER 518 MOFFETT 475 RIPLEY 397 WAINWRIGHT 329 MORRIS 364 ROLAND 477 WARNER 330 MORRIS 364 ROLAND 477 WARNER 330 MORRIS 439 SALINA 289 WASHITA HEIGHTS 527 MULDROW 476 SALISAW 478 WATSON 311	MARLOW	486	PRESTON	366	TWIN HILLS	368
McALESTER 409 PURCELL 296 VALLIANT 310 McCORD 375 PUTNAM CITY 359 VANOSS 421 McLOUD 429 QUAPAW 387 VARNUM 466 MIAMI 385 QUINTON 411 VELMA-ALMA 487 MIDWAY 316 RATTAN 441 VERDIGRIS 456 MIDWEST CITY-DEL CITY 355 REYDON 446 VIAN 479 MILLWOOD 356 RINGWOOD 281 WAGONER 518 MOFFETT 475 RIPLEY 397 WAINWRIGHT 329 MOORBLAND 532 ROFF 419 WANETTE 435 MORRIS 364 ROLAND 477 WARNER 330 MORRISON 334 RYAL 317 WASHITA HEIGHTS 527 MULDROW 476 SALLISAW 478 WATSON 311 MULHAL-ORLANDO 273 SAND SPRINGS 510 WAYNE	MASON	342	PRUE	378	TYRONE	495
McCORD 375 PUTNAM CITY 359 VANOSS 421 McLOUD 429 QUAPAW 387 VARNUM 466 MIAMI 385 QUINTON 411 VELMA-ALMA 487 MIDWAY 316 RATTAN 441 VERDIGRIS 456 MIDWEST CITY-DEL CITY 355 REYDON 446 VIAN 479 MILLWOOD 356 RINGWOOD 281 WAGONER 518 MOFFETT 475 RIPLEY 397 WAINWRIGHT 329 MOORELAND 532 ROFF 419 WANETTE 435 MORRIS 364 ROLAND 477 WARNER 330 MORRISON 334 RYAL 317 WASHINGTON 297 MOYERS 439 SALINA 289 WASHITA HEIGHTS 527 MULDROW 476 SALLISAW 478 WATSON 311 MULHALL-ORLANDO 273 SAND SPRINGS 510 WAYNE	MAUD	428	PRYOR	288	UNION	514
McLOUD 429 QUAPAW 387 VARNUM 466 MIAMI 385 QUINTON 411 VELMA-ALMA 487 MIDWAY 316 RATTAN 441 VERDIGRIS 456 MIDWEST CITY-DEL CITY 355 REYDON 446 VIAN 479 MILLWOOD 356 RINGWOOD 281 WAGONER 518 MOFFETT 475 RIPLEY 397 WAINWRIGHT 329 MOORBLAND 532 ROFF 419 WANETTE 435 MORRISON 364 ROLAND 477 WARNER 330 MORRISON 334 RYAL 317 WASHINGTON 297 MOYERS 439 SALINA 289 WASHITA HEIGHTS 527 MULDROW 476 SALLISAW 478 WATSON 311 MUSKOGEE 326 SASAKWA 463 WAYNOKA 530 NASHOBA 440 SAVANNA 412 WEBBERS FALLS <t< td=""><td>McALESTER</td><td>409</td><td>PURCELL</td><td>296</td><td>VALLIANT</td><td>310</td></t<>	McALESTER	409	PURCELL	296	VALLIANT	310
MIAMI 385 QUINTON 411 VELMA-ALMA 487 MIDWAY 316 RATTAN 441 VERDIGRIS 456 MIDWEST CITY-DEL CITY 355 REYDON 446 VIAN 479 MILLWOOD 356 RINGWOOD 281 WAGONER 518 MOFFETT 475 RIPLEY 397 WAINWRIGHT 329 MOORELAND 532 ROFF 419 WANETTE 435 MORRIS 364 ROLAND 477 WARNER 330 MORRISON 334 RYAL 317 WASHINGTON 297 MOYERS 439 SALINA 289 WASHITA HEIGHTS 527 MULDROW 476 SALLISAW 478 WATSON 311 MULHALL-ORLANDO 273 SAND SPRINGS 510 WAYNE 298 MUSKOGEE 326 SASAKWA 463 WAYNOKA 530 NASHOBA 440 SAVANNA 412 WEBBERS FALLS <td>McCORD</td> <td>375</td> <td>PUTNAM CITY</td> <td>359</td> <td>VANOSS</td> <td>421</td>	McCORD	375	PUTNAM CITY	359	VANOSS	421
MIDWAY 316 RATTAN 441 VERDIGRIS 456 MIDWEST CITY-DEL CITY 355 REYDON 446 VIAN 479 MILLWOOD 356 RINGWOOD 281 WAGONER 518 MOFFETT 475 RIPLEY 397 WAINWRIGHT 329 MOORELAND 532 ROFF 419 WANETTE 435 MORRIS 364 ROLAND 477 WARNER 330 MORRISON 334 RYAL 317 WASHINGTON 297 MOYERS 439 SALINA 289 WASHITA HEIGHTS 527 MULDROW 476 SALLISAW 478 WATSON 311 MULHALL-ORLANDO 273 SAND SPRINGS 510 WAYNE 298 MUSKOGEE 326 SASAKWA 463 WAYNOKA 530 NASHOBA 440 SAVANNA 412 WEBBERS FALLS 331 NEW LIMA 461 SCHULTER 367 WELEETKA </td <td>McLOUD</td> <td>429</td> <td>QUAPAW</td> <td>387</td> <td>VARNUM</td> <td>466</td>	McLOUD	429	QUAPAW	387	VARNUM	466
MIDWEST CITY-DEL CITY 355 REYDON 446 VIAN 479 MILLWOOD 356 RINGWOOD 281 WAGONER 518 MOFFETT 475 RIPLEY 397 WAINWRIGHT 329 MOORELAND 532 ROFF 419 WANETTE 435 MORRIS 364 ROLAND 477 WASHITGTON 297 MOYERS 439 SALINA 289 WASHITA HEIGHTS 527 MULDROW 476 SALLISAW 478 WATSON 311 MULHALL-ORLANDO 273 SAND SPRINGS 510 WAYNE 298 MUSKOGEE 326 SASAKWA 463 WAYNOKA 530 NASHOBA 440 SAVANNA 412 WEBBERS FALLS 331 NEW CASTLE 295 SEMINOLE 464 WESTERN HEIGHTS 360 NORTH ROCK CREEK 430 SENTINEL 526 WEWOKA 467 NOWATA 336 SEQUOYAH 455	MIAMI	385	QUINTON	411	VELMA-ALMA	487
MILLWOOD 356 RINGWOOD 281 WAGONER 518 MOFFETT 475 RIPLEY 397 WAINWRIGHT 329 MOORELAND 532 ROFF 419 WANETTE 435 MORRISON 364 ROLAND 477 WARNER 330 MORRISON 334 RYAL 317 WASHINGTON 297 MOYERS 439 SALINA 289 WASHITA HEIGHTS 527 MULDROW 476 SALLISAW 478 WATSON 311 MUSKOGEE 326 SASAKWA 463 WAYNOKA 530 NASHOBA 440 SAVANNA 412 WEBBERS FALLS 331 NEW LIMA 461 SCHULTER 367 WELETKA 345 NEWCASTLE 295 SEMINOLE 464 WESTERN HEIGHTS 360 NORTH ROCK CREEK 430 SENTINEL 526 WEWOKA 467 NOWATA 336 SEQUOYAH 455 WICKLIFFE	MIDWAY	316	RATTAN	441	VERDIGRIS	456
MOFFETT 475 RIPLEY 397 WAINWRIGHT 329 MOORELAND 532 ROFF 419 WANETTE 435 MORRIS 364 ROLAND 477 WARNER 330 MORRISON 334 RYAL 317 WASHINGTON 297 MOYERS 439 SALINA 289 WASHITA HEIGHTS 527 MULDROW 476 SALLISAW 478 WATSON 311 MULDROW 476 SALLISAW 463 WAYNOKA 530 NASHOBA 440 SAVANNA 412 WEBBERS FALLS 331	MIDWEST CITY-DEL CITY	355	REYDON	446	VIAN	479
MOORELAND 532 ROFF 419 WANETTE 435 MORRIS 364 ROLAND 477 WARNER 330 MORRISON 334 RYAL 317 WASHINGTON 297 MOYERS 439 SALINA 289 WASHITA HEIGHTS 527 MULDROW 476 SALLISAW 478 WATSON 311 MULHALL-ORLANDO 273 SAND SPRINGS 510 WAYNE 298 MUSKOGEE 326 SASAKWA 463 WAYNOKA 530 NASHOBA 440 SAVANNA 412 WEBBERS FALLS 331 NEW LIMA 461 SCHULTER 367 WELEETKA 345 NEWCASTLE 295 SEMINOLE 464 WESTERN HEIGHTS 360 NORTH ROCK CREEK 430 SENTINEL 526 WEWOKA 467 NOWATA 336 SEQUOYAH 455 WICKLIFFE 291 OAK GROVE 395 SHARON-MUTUAL 533	MILLWOOD	356	RINGWOOD	281	WAGONER	518
MORRIS 364 ROLAND 477 WARNER 330 MORRISON 334 RYAL 317 WASHINGTON 297 MOYERS 439 SALINA 289 WASHITA HEIGHTS 527 MULDROW 476 SALLISAW 478 WATSON 311 MULHALL-ORLANDO 273 SAND SPRINGS 510 WAYNE 298 MUSKOGEE 326 SASAKWA 463 WAYNOKA 530 NASHOBA 440 SAVANNA 412 WEBBERS FALLS 331 NEW LIMA 461 SCHULTER 367 WELEETKA 345 NEWCASTLE 295 SEMINOLE 464 WESTERN HEIGHTS 360 NORTH ROCK CREEK 430 SENTINEL 526 WEWOKA 467 NOWATA 336 SEQUOYAH 455 WICKLIFFE 291 OAK GROVE 395 SHARON-MUTUAL 533 WILSON 369 OKAY 516 SHIDLER 379	MOFFETT	475	RIPLEY	397	WAINWRIGHT	329
MORRISON 334 RYAL 317 WASHINGTON 297 MOYERS 439 SALINA 289 WASHITA HEIGHTS 527 MULDROW 476 SALLISAW 478 WATSON 311 MULHALL-ORLANDO 273 SAND SPRINGS 510 WAYNE 298 MUSKOGEE 326 SASAKWA 463 WAYNOKA 530 NASHOBA 440 SAVANNA 412 WEBBERS FALLS 331 NEW LIMA 461 SCHULTER 367 WELEETKA 345 NEWCASTLE 295 SEMINOLE 464 WESTERN HEIGHTS 360 NORTH ROCK CREEK 430 SENTINEL 526 WEWOKA 467 NOWATA 336 SEQUOYAH 455 WICKLIFFE 291 OAK GROVE 395 SHARNON-MUTUAL 533 WILSON 369 OKAY 516 SHIDLER 379 WOODWARD 534 OKAY 516 SHIDLER 379	MOORELAND	532	ROFF	419	WANETTE	435
MOYERS 439 SALINA 289 WASHITA HEIGHTS 527 MULDROW 476 SALLISAW 478 WATSON 311 MULHALL-ORLANDO 273 SAND SPRINGS 510 WAYNE 298 MUSKOGEE 326 SASAKWA 463 WAYNOKA 530 NASHOBA 440 SAVANNA 412 WEBBERS FALLS 331 NEW LIMA 461 SCHULTER 367 WELEETKA 345 NEWCASTLE 295 SEMINOLE 464 WESTERN HEIGHTS 360 NORTH ROCK CREEK 430 SENTINEL 526 WEWOKA 467 NOWATA 336 SEQUOYAH 455 WICKLIFFE 291 OAK GROVE 395 SHARON-MUTUAL 533 WILSON 369 OKAY 516 SHIDLER 379 WOODLAND 380 OKAY 516 SHIDLER 379 WOODWARD 534 OKEMAH 343 SKIATOOK 511	MORRIS	364	ROLAND	477	WARNER	330
MULDROW 476 SALLISAW 478 WATSON 311 MULHALL-ORLANDO 273 SAND SPRINGS 510 WAYNE 298 MUSKOGEE 326 SASAKWA 463 WAYNOKA 530 NASHOBA 440 SAVANNA 412 WEBBERS FALLS 331 NEW LIMA 461 SCHULTER 367 WELEETKA 345 NEW CASTLE 295 SEMINOLE 464 WESTERN HEIGHTS 360 NORTH ROCK CREEK 430 SENTINEL 526 WEWOKA 467 NOWATA 336 SEQUOYAH 455 WICKLIFFE 291 OAK GROVE 395 SHARON-MUTUAL 533 WILSON 369 OKAY 516 SHIDLER 379 WOODLAND 380 OKAY 516 SHIDLER 379 WOODWARD 534 OKLAHOMA CITY 358 SMITHVILLE 309 WYANDOTTE 389 OKLAHOMA UNION 337 SOUTH COFFEYVILLE	MORRISON	334	RYAL	317	WASHINGTON	297
MULHALL-ORLANDO 273 SAND SPRINGS 510 WAYNE 298 MUSKOGEE 326 SASAKWA 463 WAYNOKA 530 NASHOBA 440 SAVANNA 412 WEBBERS FALLS 331 NEW LIMA 461 SCHULTER 367 WELEETKA 345 NEWCASTLE 295 SEMINOLE 464 WESTERN HEIGHTS 360 NORTH ROCK CREEK 430 SENTINEL 526 WEWOKA 467 NOWATA 336 SEQUOYAH 455 WICKLIFFE 291 OAK GROVE 395 SHARON-MUTUAL 533 WILSON 369 OKAY 516 SHIDLER 379 WOODLAND 380 OKAY 516 SHIDLER 379 WOODWARD 534 OKLAHOMA CITY 358 SMITHVILLE 309 WYANDOTTE 389 OKLAHOMA UNION 337 SOUTH COFFEYVILLE 338 WYNONA 381 OKMULGEE 365 SOUTH ROCK CREEK <td>MOYERS</td> <td>439</td> <td>SALINA</td> <td>289</td> <td>WASHITA HEIGHTS</td> <td>527</td>	MOYERS	439	SALINA	289	WASHITA HEIGHTS	527
MUSKOGEE 326 SASAKWA 463 WAYNOKA 530 NASHOBA 440 SAVANNA 412 WEBBERS FALLS 331 NEW LIMA 461 SCHULTER 367 WELEETKA 345 NEW CASTLE 295 SEMINOLE 464 WESTERN HEIGHTS 360 NORTH ROCK CREEK 430 SENTINEL 526 WEWOKA 467 NOWATA 336 SEQUOYAH 455 WICKLIFFE 291 OAK GROVE 395 SHARON-MUTUAL 533 WILSON 369 OKAY 357 SHAWNEE 432 WOODLAND 380 OKAY 516 SHIDLER 379 WOODWARD 534 OKEMAH 343 SKIATOOK 511 WRIGHT CITY 312 OKLAHOMA UNION 337 SOUTH COFFEYVILLE 338 WYNONA 381 OKMULGEE 365 SOUTH ROCK CREEK 433 YALE 399 OKTAHA 327 SPAVINAW 290 </td <td>MULDROW</td> <td>476</td> <td>SALLISAW</td> <td>478</td> <td>WATSON</td> <td>311</td>	MULDROW	476	SALLISAW	478	WATSON	311
NASHOBA 440 SAVANNA 412 WEBBERS FALLS 331 NEW LIMA 461 SCHULTER 367 WELETKA 345 NEWCASTLE 295 SEMINOLE 464 WESTERN HEIGHTS 360 NORTH ROCK CREEK 430 SENTINEL 526 WEWOKA 467 NOWATA 336 SEQUOYAH 455 WICKLIFFE 291 OAK GROVE 395 SHARON-MUTUAL 533 WILSON 369 OAKDALE 357 SHAWNEE 432 WOODLAND 380 OKAY 516 SHIDLER 379 WOODWARD 534 OKEMAH 343 SKIATOOK 511 WRIGHT CITY 312 OKLAHOMA CITY 358 SMITHVILLE 309 WYANDOTTE 389 OKLAHOMA UNION 337 SOUTH COFFEYVILLE 338 WYNONA 381 OKMULGEE 365 SOUTH ROCK CREEK 433 YALE 399 OKTAHA 327 SPAVINAW	MULHALL-ORLANDO	273	SAND SPRINGS	510	WAYNE	298
NEW LIMA 461 SCHULTER 367 WELEETKA 345 NEWCASTLE 295 SEMINOLE 464 WESTERN HEIGHTS 360 NORTH ROCK CREEK 430 SENTINEL 526 WEWOKA 467 NOWATA 336 SEQUOYAH 455 WICKLIFFE 291 OAK GROVE 395 SHARON-MUTUAL 533 WILSON 369 OAKDALE 357 SHAWNEE 432 WOODLAND 380 OKAY 516 SHIDLER 379 WOODWARD 534 OKEMAH 343 SKIATOOK 511 WRIGHT CITY 312 OKLAHOMA CITY 358 SMITHVILLE 309 WYANDOTTE 389 OKLAHOMA UNION 337 SOUTH COFFEYVILLE 338 WYNONA 381 OKMULGEE 365 SOUTH ROCK CREEK 433 YALE 399 OKTAHA 327 SPAVINAW 290 YARBROUGH 496 OOLOGAH-TALALA 454 SPERRY	MUSKOGEE	326	SASAKWA	463	WAYNOKA	530
NEWCASTLE 295 SEMINOLE 464 WESTERN HEIGHTS 360 NORTH ROCK CREEK 430 SENTINEL 526 WEWOKA 467 NOWATA 336 SEQUOYAH 455 WICKLIFFE 291 OAK GROVE 395 SHARON-MUTUAL 533 WILSON 369 OAKDALE 357 SHAWNEE 432 WOODLAND 380 OKAY 516 SHIDLER 379 WOODWARD 534 OKEMAH 343 SKIATOOK 511 WRIGHT CITY 312 OKLAHOMA CITY 358 SMITHVILLE 309 WYANDOTTE 389 OKLAHOMA UNION 337 SOUTH COFFEYVILLE 338 WYNONA 381 OKMULGEE 365 SOUTH ROCK CREEK 433 YALE 399 OKTAHA 327 SPAVINAW 290 YARBROUGH 496 OOLOGAH-TALALA 454 SPERRY 512 ***	NASHOBA	440	SAVANNA	412	WEBBERS FALLS	331
NORTH ROCK CREEK 430 SENTINEL 526 WEWOKA 467 NOWATA 336 SEQUOYAH 455 WICKLIFFE 291 OAK GROVE 395 SHARON-MUTUAL 533 WILSON 369 OAKDALE 357 SHAWNEE 432 WOODLAND 380 OKAY 516 SHIDLER 379 WOODWARD 534 OKEMAH 343 SKIATOOK 511 WRIGHT CITY 312 OKLAHOMA CITY 358 SMITHVILLE 309 WYANDOTTE 389 OKLAHOMA UNION 337 SOUTH COFFEYVILLE 338 WYNONA 381 OKMULGEE 365 SOUTH ROCK CREEK 433 YALE 399 OKTAHA 327 SPAVINAW 290 YARBROUGH 496 OOLOGAH-TALALA 454 SPERRY 512 ***	NEW LIMA	461	SCHULTER	367	WELEETKA	345
NOWATA 336 SEQUOYAH 455 WICKLIFFE 291 OAK GROVE 395 SHARON-MUTUAL 533 WILSON 369 OAKDALE 357 SHAWNEE 432 WOODLAND 380 OKAY 516 SHIDLER 379 WOODWARD 534 OKEMAH 343 SKIATOOK 511 WRIGHT CITY 312 OKLAHOMA CITY 358 SMITHVILLE 309 WYANDOTTE 389 OKLAHOMA UNION 337 SOUTH COFFEYVILLE 338 WYNONA 381 OKMULGEE 365 SOUTH ROCK CREEK 433 YALE 399 OKTAHA 327 SPAVINAW 290 YARBROUGH 496 OOLOGAH-TALALA 454 SPERRY 512 VILLE 490	NEWCASTLE	295	SEMINOLE	464	WESTERN HEIGHTS	360
OAK GROVE 395 SHARON-MUTUAL 533 WILSON 369 OAKDALE 357 SHAWNEE 432 WOODLAND 380 OKAY 516 SHIDLER 379 WOODWARD 534 OKEMAH 343 SKIATOOK 511 WRIGHT CITY 312 OKLAHOMA CITY 358 SMITHVILLE 309 WYANDOTTE 389 OKLAHOMA UNION 337 SOUTH COFFEYVILLE 338 WYNONA 381 OKMULGEE 365 SOUTH ROCK CREEK 433 YALE 399 OKTAHA 327 SPAVINAW 290 YARBROUGH 496 OOLOGAH-TALALA 454 SPERRY 512 ************************************	NORTH ROCK CREEK	430	SENTINEL	526	WEWOKA	467
OAKDALE 357 SHAWNEE 432 WOODLAND 380 OKAY 516 SHIDLER 379 WOODWARD 534 OKEMAH 343 SKIATOOK 511 WRIGHT CITY 312 OKLAHOMA CITY 358 SMITHVILLE 309 WYANDOTTE 389 OKLAHOMA UNION 337 SOUTH COFFEYVILLE 338 WYNONA 381 OKMULGEE 365 SOUTH ROCK CREEK 433 YALE 399 OKTAHA 327 SPAVINAW 290 YARBROUGH 496 OOLOGAH-TALALA 454 SPERRY 512 ***	NOWATA	336	SEQUOYAH	455	WICKLIFFE	291
OKAY 516 SHIDLER 379 WOODWARD 534 OKEMAH 343 SKIATOOK 511 WRIGHT CITY 312 OKLAHOMA CITY 358 SMITHVILLE 309 WYANDOTTE 389 OKLAHOMA UNION 337 SOUTH COFFEYVILLE 338 WYNONA 381 OKMULGEE 365 SOUTH ROCK CREEK 433 YALE 399 OKTAHA 327 SPAVINAW 290 YARBROUGH 496 OOLOGAH-TALALA 454 SPERRY 512 ***	OAK GROVE	395	SHARON-MUTUAL	533	WILSON	369
OKEMAH 343 SKIATOOK 511 WRIGHT CITY 312 OKLAHOMA CITY 358 SMITHVILLE 309 WYANDOTTE 389 OKLAHOMA UNION 337 SOUTH COFFEYVILLE 338 WYNONA 381 OKMULGEE 365 SOUTH ROCK CREEK 433 YALE 399 OKTAHA 327 SPAVINAW 290 YARBROUGH 496 OOLOGAH-TALALA 454 SPERRY 512 TARBROUGH 496	OAKDALE	357	SHAWNEE	432	WOODLAND	380
OKLAHOMA CITY 358 SMITHVILLE 309 WYANDOTTE 389 OKLAHOMA UNION 337 SOUTH COFFEYVILLE 338 WYNONA 381 OKMULGEE 365 SOUTH ROCK CREEK 433 YALE 399 OKTAHA 327 SPAVINAW 290 YARBROUGH 496 OOLOGAH-TALALA 454 SPERRY 512	OKAY	516	SHIDLER	379	WOODWARD	534
OKLAHOMA UNION337SOUTH COFFEYVILLE338WYNONA381OKMULGEE365SOUTH ROCK CREEK433YALE399OKTAHA327SPAVINAW290YARBROUGH496OOLOGAH-TALALA454SPERRY512	OKEMAH	343	SKIATOOK	511	WRIGHT CITY	312
OKMULGEE365SOUTH ROCK CREEK433YALE399OKTAHA327SPAVINAW290YARBROUGH496OOLOGAH-TALALA454SPERRY512	OKLAHOMA CITY	358	SMITHVILLE	309	WYANDOTTE	389
OKTAHA 327 SPAVINAW 290 YARBROUGH 496 OOLOGAH-TALALA 454 SPERRY 512	OKLAHOMA UNION	337	SOUTH COFFEYVILLE	338	WYNONA	381
OOLOGAH-TALALA 454 SPERRY 512	OKMULGEE	365	SOUTH ROCK CREEK	433	YALE	399
	OKTAHA	327	SPAVINAW	290	YARBROUGH	496
OPTIMA 492 STIDHAM 318	OOLOGAH-TALALA	454	SPERRY	512		
	OPTIMA	492	STIDHAM	318		


THE DISTRICT REPORT LAYOUT

The information presented in the "Profiles District Report" is divided into three major reporting categories: (1) <u>Community Characteristics</u>, (2) <u>District Educational Process</u>, and (3) <u>Student Performance</u>. Each of these categories represent a column of information on each school district's report (see diagram below).

The first column has two parts. The first offers general information that identifies the district and gives the information required to contact the Superintendent. The second part, labeled Community Characteristics provides a statistical sketch of the featured district's community. This information has been obtained primarily from the 2000 census and has been specifically tabulated on those persons who live within the school district boundaries. Included is information about the educational attainment of adults, average household income, and other socioeconomic indicators.

The <u>District Educational Process</u> section reflects the learning environment provided by the school district. This section includes information on the credentials of teachers, the number of administrators and other staff, information on the various academic programs offered, and high school curriculum offerings. Additionally, a table in this section reports the amount of money the district spent in each of the major financial reporting categories.

The <u>Student Performance</u> section of the report contains information on test scores for the Oklahoma Core Curriculum Tests, also known as the Criterion-Referenced Tests (CRT). Additional data is included to show how graduating seniors fared in higher education, as well as the percentage of students who participated in Career-Tech programs in conjunction with their high school course work.

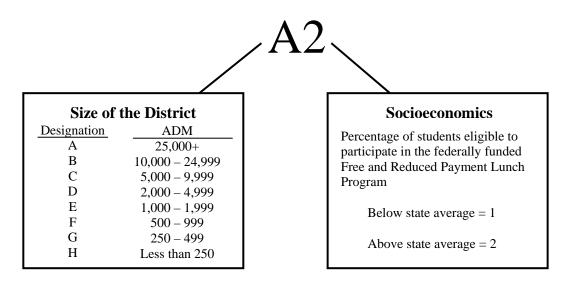


COMMUNITY GROUPING MODEL


The great diversity in Oklahoma communities, and the school districts that serve them, causes difficulty in contrasting district educational effectiveness. One way to make meaningful comparisons is to break the communities into "peer groups." In this way, the educational effectiveness of a school district serving its community can be compared to the educational effectiveness of districts serving similar communities.

Therefore, the Office of Accountability employs a "Community Grouping Model" that utilizes a district's Average Daily Membership (ADM) and the percentage of students that are eligible to participate in the federally funded Free and Reduced Payment Lunch Program. The Free and Reduced Payment Lunch Program is based on the income of the student's parents and serves as a good measure of poverty within a district. The larger percentage of students eligible for the program, the more impoverished the district community.

The model breaks the state's school districts into "district communities" which are categorized with a letter designation of A through H based upon district ADM (see listing below) and a numeric designation of 1 or 2 based upon the percentage of students eligible to participate in the Free and Reduced Payment Lunch Program. District communities with eligibility percentages above the state average (higher poverty) are given the designation of 2 while the remaining districts are given the designation of 1. This combination of letters and numbers yields 16 community group designations, A1 through H2.



The "Profiles District Report," in most cases, reports an indicator for the featured district and gives two comparative statistics, Community Group Average and State Average. The Community Group Average is the average of all the districts in a given community group (districts serving similar communities). For a listing of districts within each group, see Appendix B "Index by Community Group."



EXPLANATION OF TERMS AND DATA

General Information

District Name

The name of the school district for which information is being presented.

County Name

The county in which the district resides, or the county in which the Superintendent's office resides if the district covers multiple counties.

Address & Telephone Number

Information needed to contact the Superintendent of the featured district.

Community Characteristics [2000 census data except where noted]

Much of the information presented in this section is based on persons living within each school district's boundaries and was collected during the 2000 census. A few districts have been annexed or consolidated since the data was originally tabulated. The data for consolidated districts has been re-distributed to the districts receiving their students. For those districts that consolidated with multiple districts, the re-distribution of data was based on what percentage of the consolidating district's average daily membership (ADM) transferred to each of the receiving districts.

Community Group

See explanation on Page xvii.

Ethnic Makeup

Ethnic makeup of the district as determined through the district's Fall Enrollment count, based on all sites including alternative and special education centers. [State Department of Education (SDE)]

Average Property Valuation per Student

Total assessed value of property within the boundaries of the district divided by the average daily membership (ADM), or average enrollment, for 2009. These figures were supplied in December, 2009 and were current as of that date. [Oklahoma Tax Commission / SDE]

Students Eligible for Free or Reduced Lunch

The number of students eligible for participation in the federally funded Free or Reduced Payment Lunch Program divided by the district's total Fall Enrollment. [SDE]

District Population

The number of residents living within the boundaries of the district in April of 2000.

Poverty Rate

Persons living below the poverty level in 1999 as a percentage of all persons for whom poverty status could be determined.

Unemployment Rate

The ratio of unemployed persons to total persons in the civilian labor force expressed as a percentage. Civilian labor force consists of all persons age 16 and older that are employed, or wish to be employed.

Average Household Income

The average income of the households within the district. The figures are based on wages earned by all working members of the household in 1999.

Single-Parent Families

The percentage of family households with children headed by a single parent, plus non-family households with children, expressed as a percentage of all households with children as of April 2000.

Highest Educational Level for Adults

The percentage of the population age 25 and older having attained various levels of education as of April 2000.

1st- 3rd Graders Receiving Reading Remediation

This represents the percentage of 1st through 3rd grade students who were on reading remediation programs during the school year. The information was reported in the "Reading Sufficiency Act Report" published by the State Department of Education. Districts administered approved reading assessment instruments and reported the results to the State Department of Education by site and grade. The rate was calculated by taking the number of students on reading remediation program in 1st through 3rd grades and dividing it by 1st through 3rd grade fall enrollment. [SDE]

Average Number of Days Absent per Student

The average daily attendance divided by the average daily membership, subtracted from 1, with result being multiplied by 175 school days. [SDE]

Mobility Rate (Incoming Students)

The number of incoming students divided by the sum of total enrollment plus incoming students minus outgoing students. [O of A / SDE]

Suspensions of 10 Days or Less

Principals were surveyed about the number of suspensions at their school during the school year with a duration of 10 days or less. This indicator was expressed as a ratio of fall enrollment to incidents of suspension. Schools not responding to the Office of Accountability survey were not included in this calculation. [O of A / SDE]

Suspensions of More than 10 Days

Principals were surveyed about the number of suspensions at their school during the school year with a duration of more than 10 days. This indicator was expressed as a ratio of fall enrollment

to incidents of suspension. Schools not responding to the Office of Accountability survey were not included in this calculation. [O of A / SDE]

Volunteer Hours per Student

Principals were surveyed about the number of volunteer hours at their school during the school year. This number was then divided by fall enrollment. Schools not responding to the Office of Accountability survey were not included in this calculation. [O of A / SDE]

Parents attending at least One Parent-Teacher Conference

The principals' estimation of what percentage of the students had at least one parent or guardian attend a minimum of one parent-teacher conference. Schools not responding to the Office of Accountability survey were not included in this calculation. [O of A]

Juveniles Charged

The juvenile statistics are based on criminal offenses only. This number refers to those juveniles charged with an offense from September of 2008 to August of 2009, who reported that they attended one of the schools in the district, expressed as a ratio of fall enrollment to juvenile offenders. For the purposes of generating statewide averages, schools with no information reported were assumed to have no juveniles charged with an offense. On the District Report these districts were listed as "None Reported." Alternative and special education centers are not included in the tabulation of data. [Office of Juvenile Affairs (OJA) / SDE]

Offenses per Juvenile Charged

The juvenile statistics are based on criminal offenses only. The average number of offenses committed by each of the charged juveniles who reported that they attended one of the schools in the district. Excludes alternative and special education centers. [OJA]

The Number of Those Charged Who were Alleged Gang Members

The number of juvenile offenders whom reported that they attended one of the schools in the district and were deemed to have gang affiliation. Excludes alternative and special education centers. [OJA]

Symbol Key

A key identifying all of the symbols or abbreviations used in the report. They are:

ADM = Average Daily Membership (average enrollment)

FTE = Full-Time Equivalent

NA = Not Applicable

** = Data protected by privacy laws

FTR = School/District Failed to Respond to Office of Accountability Survey with usable data

DNA = Data Not Available

RM = Revised Methodology

District Educational Process [State Department of Education (2008-09) except where noted]

All of the statistics in this section are based on the 1,779 schools included in the "Profiles 2009" report series unless otherwise noted. Alternative and special education centers are excluded because of their specialized missions.

Grade Organization, Area, and Enrollment

The grades offered by the district and the number of school sites open during the school year. The area of the district in square miles and student density expressed in students per square mile is also displayed in this section.

2007/2008 Average Daily Membership (ADM)

The average number of students on the school roster throughout the 2007-2008 school year. Also referred to as average enrollment. ADM includes all sites.

2008/2009 Average Daily Membership (ADM)

The average number of students on the school roster throughout the 2008-2009 school year. Also referred to as average enrollment. ADM includes all sites.

Change in ADM from 2007/2008 to 2008/2009

The numeric and percentage change in average daily membership between the 2007-08 school year and the 2008-09 school year.

Students Identified as Gifted and Talented

The number of students identified as Gifted and Talented divided by the district's total Fall Enrollment.

Students in Special Education

The number of students in Special Education Programs divided by the district's total Fall Enrollment.

Non-Special Ed. Teachers (FTEs)

Non-Special Ed. Teachers (job code = 210 or 213 except program code = 240 or 241) are counted based upon the percentage of the day they spend in the classroom and their contract length in order to calculate their Full Time Equivalent (FTE). This count excludes the time teachers spend teaching at alternative and special education centers.

Average Salary (w/ Fringe) of Non-Special Ed. Teachers

Teacher salaries are allocated to school sites based upon the percentage of time spent at each school site (the majority of teachers in the state spend 100% of their time at one school site). Coop teachers were the only exception, as their time was only considered at the district level and was fully attributed to the district that submitted their records. The total of all salaries paid to non-special education teachers are then divided by total non-special education teacher FTEs to obtain the average salary per non-special education teacher FTE. These figures include fringe benefits, but exclude extra duty pay.

Non-Special Ed. Teachers with Advanced Degree(s)

The percentage of non-special education teachers with a college degree beyond a bachelor's degree. This calculation is weighted by teacher FTE.

Average Years of Experience for Non-Special Ed. Teachers

This average is determined by weighting the average years of experience by the FTE for each non-special education teacher.

Special Education Teachers (FTEs)

Special Education Teachers (job code = 210 or 213 AND program code = 240 or 241) are counted based upon the percentage of the day they spend in the classroom and their contract length in order to calculate their Full Time Equivalent (FTE). This count excludes the time Special Education teachers spend teaching at alternative and special education centers.

Counselors (FTEs)

Counselors (job code = 203) are counted based upon the percentage of the day they spend in the school and their contract length in order to calculate their Full Time Equivalent (FTE). This count excludes the time counselors spend at alternative and special education centers.

Other Certified Professional Staff (FTEs)

All certified personnel except teachers, counselors, and administrators. This count excludes the time these staff members spend at alternative and special education centers.

School and District Administrators (FTEs)

Administrators (job code = 100 series) perform management activities that require developing broad policies and executing those policies through direction of individuals at all levels. This also includes high-level administrative activities performed directly for policy makers. This count excludes the time administrators spend at alternative and special education centers.

Average Salary of Administrators

Total salary of administrators divided by the total number of administrator FTEs. These figures include fringe benefits, but exclude extra duty pay.

Teachers per Administrator

Teacher FTE (all teachers) divided by the Administrator FTE.

District Revenue (ALL FUNDS)

There are many different "Funds" in which a school district may deposit revenue and from which it may make expenditures. "Profiles 2009" reports revenues and expenditures using "ALL FUNDS." The three basic sources of school district revenue in the state of Oklahoma are: Local & County, State, and Federal. (See Appendix C in this report and the "Profiles 2009 State Report" for a further description of district finances).

District Expenditures (ALL FUNDS)

There are many different "Funds" in which a school district may deposit revenue and from which it may make expenditures. "Profiles 2009" reports revenues and expenditures using "ALL FUNDS." ALL FUNDS excludes Trust & Agency Fund and Bond Fund. Also, note that Debt Service, which is the major component of the Sinking Fund, has been accounted for separately to not adversely affect expenditure percentages in other areas. The expenditures are reported two

ways. First, expenditures in each category are reported as a percentage of the total expenditures and second as the actual dollars spent per ADM (See Appendix C in this report and the "Profiles 2009 State Report" for a further description of district finances).

Average HS Curriculum

Oklahoma high schools must offer a minimum of 38 units or courses per year although four units may be offered on a two year alternating plan. These courses may be broken down into the following six core areas plus electives: language arts, science, math, social studies, arts, and foreign languages or computer technology. This curriculum table looks at only the six core areas noted above. A more detailed explanation of course offerings can be found in the "Profiles 2009 State Report." This information is based on those high school sites covered in the "Profiles 2009" report series, which offer 10th grade, and above. For districts with junior high schools, the 9^{th} grade course offerings of each junior high were added to the course offerings for each high school in the district. For districts with multiple high school sites, the number posted reflects the average number of courses offered in each subject area. However, for districts with $9^{th} - 10^{th}$ grade centers and $11^{th} - 12^{th}$ grade centers, the course offerings were summed at the district level.

Student Performance

All of the statistics in this section are based on the 1,779 schools included in the "Profiles 2009" report series unless otherwise noted. Alternative and special education centers are excluded because of their specialized missions.

Oklahoma Core Curriculum Tests

Results of the Oklahoma Core Curriculum tests, also referred to as the Criterion-Referenced Tests (CRT), are graphed for grades 3 through 8. Results are shown as the percentage of students scoring at, or above, the "Satisfactory" level set by the State Board of Education. The scores posted only include the results for "Regular Education – Full Academic Year (FAY)" students. "Regular Education – FAY" students equate to rank and file students that have attended the same school for at least one full year. The results include the scores from alternative sites. [SDE]

End-of-Instruction Tests

The End-of-Instruction (EOI) tests are administered to students as they complete Algebra I, English II, U.S. History, Biology I, Algebra II, Geometry and English III. The tests measure how well each student has mastered the course content as outlined in the Priority Academic Student Skills (PASS) curriculum. Results are shown as the percentage of students scoring at, or above, the "Satisfactory" level set by the State Board of Education. The scores posted only include the results for "Regular Education – Full Academic Year" students. The results include the scores from alternative sites. [SDE]

4-Year Dropout Rate

First, the total number of dropouts for a graduating class was calculated by adding the dropout counts (under age 19) for the 9th, 10th 11th and 12th grades over the previous four-year period, respectively. This sum was labeled "Legal Dropouts". The four-year dropout rate for a given graduating class is then generated by dividing "Legal Dropouts" by the sum of their graduates plus "Legal Dropouts". It is assumed that this denominator accounts for all members of the graduating class except for those who were dropped from the rolls for legitimate reasons. [SDE]

Senior Graduation Rate

The senior graduation rate is computed by dividing the number of graduates by the sum of the graduate count plus senior dropouts (under age 19). It is assumed that this denominator accounts for all seniors except for those who were dropped from the rolls for legitimate reasons. [SDE]

Average GPA of HS Seniors

Principals at each high school in the state were requested to report the average Grade Point Average (GPA) for their senior class. All comparative numbers (averages) are based solely on information submitted by high schools responding to the Office of Accountability survey. A weighted average based on 12th graders was used for all comparative averages and for districts with multiple high school sites. Schools not responding to the survey were not included in this calculation. [O of A]

Career-Tech Occupationally-Specific Program Participation Rate

This refers to the percent of the senior class that had ever enrolled in an occupationally-specific Career-Tech program during their high school career. The classes were followed for a four-year period. This number is the senior class Career-Tech enrollments divided by total members of the

senior class. The Career-Tech performance measures are a three-year average based on the graduating classes of 2006 through 2008. This information is based on those high school sites covered in the "Profiles 2009" reports, which offer 12th grade. A more detailed explanation of the methodology used can be obtained from the Office of Accountability. [Department of Career and Technology Education (Career-Tech) / SDE]

Career-Tech Occupationally-Specific Program Completion Rate

This rate is based on Occupationally-Specific Program (OSP) completers as a percentage of OSP enrollments. Completers are students who have completed one or more of the competencies required for the program. The Career-Tech performance measures are a three-year average based on the graduating classes of 2006 through 2008. The classes were followed for a four-year period. This information is based on those high school sites covered in the "Profiles 2009" reports, which offer 12th grade. A more detailed explanation of the methodology used can be obtained from the Office of Accountability. [Career-Tech / SDE]

Average ACT Score

The average ACT score of all 2008-09 high school graduates in the district having taken the ACT any time during their high school career. The ACT is scored on a scale of 1 to 36. A weighted average based on the number of students who took the ACT was used for districts with multiple high school sites. [OSRHE]

High School Graduates Completing Regents' College-Bound Curriculum

Principals were asked to report the number of 2008-09 high school graduates having completed the 15 units required for admission to Oklahoma public colleges and universities. This number was then divided by the number of 2008-09 graduates. Schools not responding to the Office of Accountability survey were not included in the calculation. [O of A / SDE]

Out-of-State College-Going Rate

Principals were asked to report the number of 2008-09 high school graduates who were planning to attend out-of-state colleges. This number was then divided by the number of 2008-09 graduates. Schools not responding to the Office of Accountability survey were not included in this calculation. [O of A / SDE]

Oklahoma College-Going Rate

The average number of graduates from the district attending an Oklahoma public college or university during the last three years. The rate used is referred to as the "Linear Rate" because it only includes those students who went directly from high school to college. A three-year running average is used in order to most accurately represent the college-going trends of students from smaller districts. Students included in this calculation were freshmen in the fall of 2005, 2006, or 2007. [OSRHE]

Oklahoma College Freshmen taking at least one remedial course in Math, English, Science, or Reading

The percentage of Oklahoma public college freshmen from each district who, during their freshman year, were required to take at least one remedial course in Math, English, Science, or Reading, before beginning college-level coursework in these areas. This calculation is also a three-year running average. Students included in this calculation were freshmen in the fall of 2006, 2007, or 2008. [OSRHE]

Oklahoma College Freshmen with GPA of 2.0 or Above

The percentage of Oklahoma public college freshmen from each district who achieved a GPA of 2.0 or greater during their first semester in college. This calculation is also a three-year running average. Students included in this calculation were freshmen in the fall of 2005, 2006, or 2007. [OSRHE]

Oklahoma College Completion Rate

The college completion rate was calculated on students who enrolled for the fall semester after their graduation from high school and who were degree-seeking at that time. These students were then given three years to complete an associate's degree and six years to complete a bachelor's degree. The rate is based on a three-year running average, which means that some of the students involved in the study may have graduated from an Oklahoma high school as much as nine years ago. This calculation is based on students who were freshmen in the fall of 1999, 2000, or 2001. Because some high schools may have closed since this time, the rate includes only those students who graduated from a high school that was still open during the 2008-09 school year. [OSRHE]

APPENDIX A

County	District	Community Group	Page Number
ADAIR	BELL	H2 1	1
	CAVE SPRINGS	H2	2
	DAHLONEGAH	H2	3
	GREASY	H2	4
	MARYETTA	F2	5
	PEAVINE	H2	6
	ROCKY MOUNTAIN	H2	7
	SKELLY	H2	8
	STILWELL	E2	9
	WATTS	G2	10
	WESTVILLE	E2	11
	ZION	G2	12
ALFALFA	BURLINGTON	H1	13
1 122 1 122 1 1	CHEROKEE	G1	14
	TIMBERLAKE	G2	15
ATOKA	ATOKA	F2	16
7110111	CANEY	G2	17
	FARRIS	H2	18
	HARMONY	H2	19
	LANE	H2	20
	STRINGTOWN	H2	21
	TUSHKA	G2	22
BEAVER	BALKO	H1	23
BLAVER	BEAVER	G1	24
	FORGAN	H1	25
	TURPIN	G2	26
BECKHAM	ELK CITY	D1	27
BECKIII IIVI	ERICK	G1	28
	MERRITT	F1	29
	SAYRE	F1	30
BLAINE	CANTON	G2	31
DE/ III LE	GEARY	G2	32
	OKEENE	G2 G1	33
	WATONGA	F2	34
BRYAN	ACHILLE	G2	35
DK17HV	BENNINGTON	G2	36
	CADDO	G2	37
	CALERA	F2	38
	COLBERT	F2	39
	DURANT	D2	40
	ROCK CREEK	G2	41
	SILO	F2	42
CADDO	ANADARKO	E2	43
CADDO	BINGER-ONEY	G2	44
	BOONE-APACHE	F2	45
	CARNEGIE	F2 F2	45 46
	CEMENT	G2	40 47
	CYRIL	G2 G2	48
	FORT COBB-BROXTON	G2 G2	48 49
	TOKT CODD-DROATON	U2	47

County	District	Community Group	Page Number
CADDO (Continued)	GRACEMONT	H2 1	50
,	HINTON	F1	51
	HYDRO-EAKLY	G2	52
	LOOKEBA SICKLES	H2	53
CANADIAN	BANNER	H1	54
	CALUMET	G2	55
	DARLINGTON	H2	56
	EL RENO	D2	57
	MAPLE	H1	58
	MUSTANG	C1	59
	PIEDMONT	D1	60
	RIVERSIDE	H2	61
	UNION CITY	G1	62
	YUKON	C1	63
CARTER	ARDMORE	D2	64
	DICKSON	E1	65
	FOX	G2	66
	HEALDTON	F2	67
	LONE GROVE	E1	68
	PLAINVIEW	E1	69
	SPRINGER	H2	70
	WILSON	F2	71
	ZANEIS	G2	72
CHEROKEE	BRIGGS	G2	73
	GRAND VIEW	G2	74
	HULBERT	F2	75
	KEYS	F2	76
	LOWREY	H2	77
	NORWOOD	H2	78
	PEGGS	H2	79
	SHADY GROVE	H2	80
	TAHLEQUAH	D2	81
	TENKILLER	G2	82
	WOODALL	F2	83
CHOCTAW	BOSWELL	G2	84
	FORT TOWSON	G2	85
	GOODLAND	H2	86
	GRANT	H2	87
	HUGO	E2	88
	SOPER	G2	89
	SWINK	H2	90
CIMARRON	BOISE CITY	G2	91
	FELT	H2	92
	KEYES	H1	93
	PLAINVIEW	H2	94
CLEVELAND	LEXINGTON	E2	95
	LITTLE AXE	E2	96
	MOORE	B1	97
	NOBLE	D1	98

County	Distri	ot	Community Group	Page Number
CLEVELAND (Continued)	NORMAN	Ci.	B1	99
CLE VELAND (Continued)	ROBIN HILL		H1	100
COAL	COALGATE		F2	100
COAL				
	COTTONWOOD		H2	102
COMMISSION	TUPELO		G2	103
COMANCHE	BISHOP		G2	104
	CACHE		E1	105
	CHATTANOOGA		G1	106
	ELGIN		E1	107
	FLETCHER		F1	108
	FLOWER MOUND		G1	109
	GERONIMO		G2	110
	INDIAHOMA		G1	111
	LAWTON		B2	112
	STERLING		G1	113
COTTON	BIG PASTURE		H1	114
	TEMPLE		H2	115
	WALTERS		F1	116
CRAIG	BLUEJACKET		H2	117
	KETCHUM		F2	118
	VINITA		E2	119
	WELCH		G1	120
	WHITE OAK		H2	121
CREEK	ALLEN-BOWDEN		G2	122
	BRISTOW		E2	123
	DEPEW		G2	124
	DRUMRIGHT		F2	125
	GYPSY		H2	126
	KELLYVILLE		E2	127
	KIEFER		G1	128
	LONE STAR		F1	129
	MANNFORD		E2	130
	MILFAY		H2	131
	MOUNDS		F2	132
	OILTON		G2	133
	OLIVE		G2	134
	PRETTY WATER		H1	135
	SAPULPA		D1	136
CUSTER	ARAPAHO-BUTLER		G1	137
COSTER	CLINTON		D2	138
	THOMAS-FAY-CUSTER	>	G1	139
	WEATHERFORD	· ·	E1	140
DELAWARE	CLEORA		H1	141
DELAWARE	COLCORD		F2	142
	GROVE		D2	142
			E2	
	JAY			144
	KANSAS		F2	145
	KENWOOD		H2	146
	LEACH		H2	147

County	District	Community Group	Page Number
DELAWARE (Continued)	MOSELEY	G2	148
DELAWARE (Continued)	OAKS-MISSION	G2 G2	146
DEWEY	SEILING	G2 G2	150
DEWEI	TALOGA	H2	150
		п2 G1	
ELLIC	VICI		152
ELLIS	ARNETT	H1	153
	FARGO GAGE	H2	154
		H2 G1	155
CAREIELD	SHATTUCK		156
GARFIELD	CHISHOLM COVINGTON-DOUGLAS	F1 G 2	157
			158
	DRUMMOND	G1	159
	ENID	C2	160
	GARBER KREMI DI HILLEDALE	G1	161
	KREMLIN-HILLSDALE	G1	162
	PIONEER-PLEASANT VALE	F2	163
CARANI	WAUKOMIS	G1	164
GARVIN	ELMORE CITY-PERNELL	F1	165
	LINDSAY	E1	166
	MAYSVILLE	G2	167
	PAOLI	G2	168
	PAULS VALLEY	E2	169
	STRATFORD	F2	170
	WHITEBEAD	G2	171
	WYNNEWOOD	F1	172
GRADY	ALEX	G2	173
	AMBER-POCASSET	G1	174
	BRIDGE CREEK	E1	175
	CHICKASHA	D2	176
	FRIEND	H1	177
	MIDDLEBERG	H1	178
	MINCO	F1	179
	NINNEKAH	G2	180
	PIONEER	G1	181
	RUSH SPRINGS	F1	182
	TUTTLE	E1	183
CDANT	VERDEN	G2	184
GRANT	DEER CREEK-LAMONT	H1	185
	MEDFORD	H1	186
	POND CREEK-HUNTER	G1	187
CDEED	WAKITA	H1	188
GREER	GRANITE	H1	189
HADMON	MANGUM	F2	190
HARMON	HOLLIS	F2	191
HARPER	BUFFALO	G1	192
HACIZELI	LAVERNE	G1	193
HASKELL	KEOTA	G2	194
	KINTA	H2	195
	McCURTAIN	G2	196

		Community	Page
County	District	Group	Number
HASKELL (Continued)	STIGLER	E2	197
	WHITEFIELD	H2	198
HUGHES	CALVIN	H2	199
	DUSTIN	H2	200
	HOLDENVILLE	E2	201
	MOSS	G1	202
	STUART	G2	203
	WETUMKA	G2	204
JACKSON	ALTUS	D1	205
	BLAIR	G1	206
	DUKE	H2	207
	ELDORADO	H2	208
	NAVAJO	G1	209
	OLUSTEE	H2	210
JEFFERSON	RINGLING	G2	211
	RYAN	H2	212
	TERRAL	H2	213
	WAURIKA	G2	214
JOHNSTON	COLEMAN	H2	215
JOHN STON	MANNSVILLE	H2	216
	MILBURN	H2	217
	MILL CREEK	H2	218
	RAVIA	H2	219
	TISHOMINGO	F2	220
	WAPANUCKA	H2	221
KAY	BLACKWELL	E2	222
1771	BRAMAN	H2	223
	KAW CITY (Closed)	H1	224
	KILDARE	H1	225
	NEWKIRK	F2	226
	PECKHAM	H2	227
	PONCA CITY	C2	228
	TONKAWA	F2	229
KINGFISHER	CASHION	F1	230
KII (GI ISIILK	DOVER	H2	231
	HENNESSEY	F2	232
	KINGFISHER	E1	233
	LOMEGA	H2	234
	OKARCHE	G1	235
KIOWA	HOBART	F2	236
IXIO W I	LONE WOLF	H2	237
	MOUNTAIN VIEW-GOTEBO	H2	238
	SNYDER	F2	239
LATIMER	BUFFALO VALLEY	H2	240
LATIVILA	PANOLA	G1	240
	RED OAK	H2	241
	WILBURTON	E1	242
LeFLORE	ARKOMA	G2	243
Lor Lord	BOKOSHE	H2	244
	DONOBIL	112	∠ +3

			Community	Page
County		District	Group	Number
LeFLORE (Continued)	CAMERON		G2	246
	FANSHAWE		H2	247
	HEAVENER		E2	248
	HODGEN		G2	249
	HOWE		G2	250
	LeFLORE		H2	251
	MONROE		H2	252
	PANAMA		F2	253
	POCOLA		F2	254
	POTEAU		D1	255
	SHADY POINT		H2	256
	SPIRO		E2	257
	TALIHINA		F2	258
	WHITESBORO		H2	259
	WISTER		F2	260
LINCOLN	AGRA		G2	261
	CARNEY		H2	262
	CHANDLER		E1	263
	DAVENPORT		G2	264
	MEEKER		F1	265
	PRAGUE		E1	266
	STROUD		F2	267
	WELLSTON		F1	268
	WHITE ROCK		H2	269

County	District	Community Group	Page Number
LOGAN	COYLE	G2	270
	CRESCENT	F2	271
	GUTHRIE	D2	272
	MULHALL-ORLANDO	H1	273
LOVE	GREENVILLE	H2	274
	MARIETTA	F2	275
	THACKERVILLE	G2	276
	TURNER	G2	277
MAJOR	ALINE-CLEO	H1	278
	CIMARRON	G1	279
	FAIRVIEW	F1	280
	RINGWOOD	G1	281
MARSHALL	KINGSTON	E2	282
	MADILL	E2	283
MAYES	ADAIR	F1	284
	CHOUTEAU-MAZIE	F2	285
	LOCUST GROVE	E2	286
	OSAGE	G1	287
	PRYOR	D1	288
	SALINA	F2	289
	SPAVINAW	H2	290
	WICKLIFFE	H2	291
McCLAIN	BLANCHARD	E1	292
	BYARS	H2	293
	DIBBLE	F2	294
	NEWCASTLE	E1	295
	PURCELL	E1	296
	WASHINGTON	F1	297
	WAYNE	G2	298
McCURTAIN	BATTIEST	H2	299
	BROKEN BOW	E2	300
	DENISON	G2	301
	EAGLETOWN	H2	302
	FOREST GROVE	H2	303
	GLOVER	H2	304
	HAWORTH	F2	305
	HOLLY CREEK	H2	306
	IDABEL	E2	307
	LUKFATA	G2	308
	SMITHVILLE	G2	309
	VALLIANT	E2	310
	WATSON	H2	311
	WRIGHT CITY	G2	312
McINTOSH	CHECOTAH	E2	313
	EUFAULA	E2	314
	HANNA	H2	315
	MIDWAY	H2	316
	RYAL	H2	317
	STIDHAM	H2	318

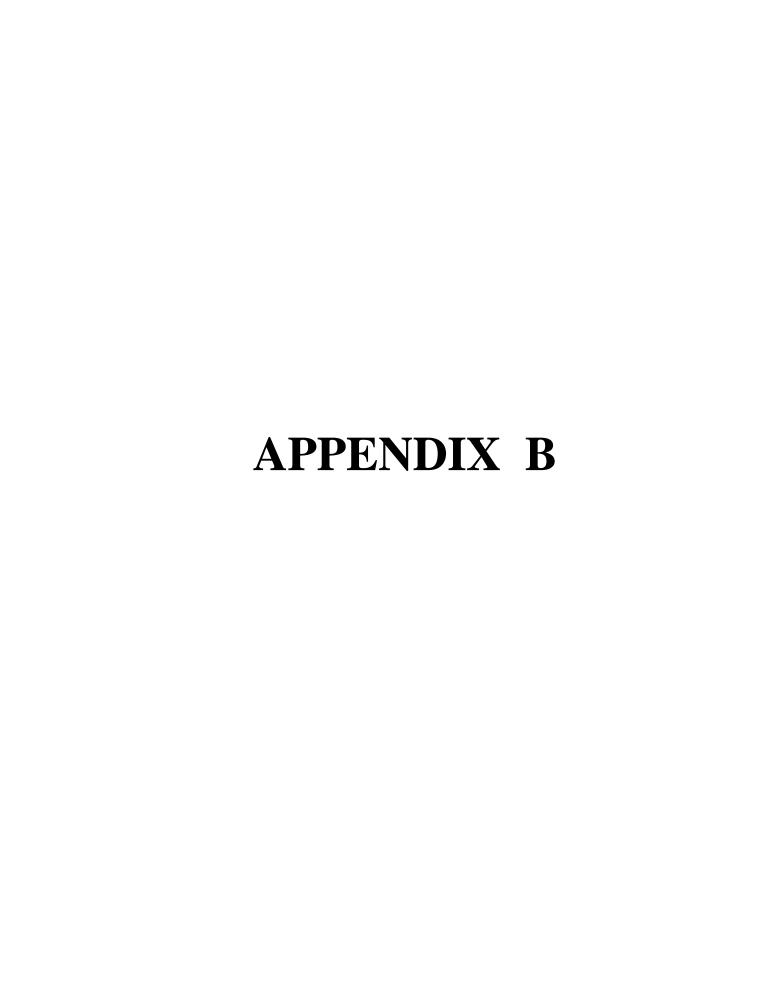
County	District	Community Group	Page Number
MURRAY	DAVIS	F1	319
WORKAT	SULPHUR	E2	320
MUSKOGEE	BOYNTON-MOTON	H2	321
WOSKOGLE	BRAGGS	H2	322
	FORT GIBSON	E1	323
	HASKELL	F1	323
	HILLDALE	E1	324
	MUSKOGEE	C2	326
	OKTAHA	F1	327
	PORUM	F2	328
	WAINWRIGHT	H2	329
	WARNER	F2	339
	WEBBERS FALLS	G2	331
NOBLE	BILLINGS	H2	332
NOBLE	FRONTIER	п2 G2	333
		F2	333 334
	MORRISON	F2 E1	
NOWATA	PERRY		335
NOWATA	NOWATA	E1	336
	OKLAHOMA UNION	F2	337
OWELIGWEE	SOUTH COFFEYVILLE	G2	338
OKFUSKEE	BEARDEN	H2	339
	BOLEY	H2	340
	GRAHAM	H1	341
	MASON	H2	342
	OKEMAH	F2	343
	PADEN	H2	344
OWI AHOMA	WELEETKA	G2	345
OKLAHOMA	BETHANY	E1	346
	CHOCTAW/NICOMA PARK	D1	347
	CROOKED OAK	E2	348
	CRUTCHO	G2	349
	DEER CREEK	D1	350
	EDMOND	B1	351
	HARRAH	D1	352
	JONES	E1	353
	LUTHER	F2	354
	MIDWEST CITY-DEL CITY	B2	355
	MILLWOOD	F2	356
	OAKDALE	F1	357
	OKLAHOMA CITY	A2	358
	PUTNAM CITY	B2	359
OWN MAN CERE	WESTERN HEIGHTS	D2	360
OKMULGEE	BEGGS	E2	361
	DEWAR	G2	362
	HENRYETTA	E2	363
	MORRIS	E1	364
	OKMULGEE	E2	365
	PRESTON	F1	366
	SCHULTER	H2	367

	volume 2 of 2	Community	Dogo
County	District	Group	Page Number
OKMULGEE (Continued)	TWIN HILLS	G1 0up G1	368
ORWICEGEE (Continued)	WILSON	G2	369
OSAGE	ANDERSON	G1	370
OSTIGE	AVANT	H2	371
	BARNSDALL	G1	372
	BOWRING	H2	373
	HOMINY	F2	374
	McCORD	H1	375
	OSAGE HILLS	H2	376
	PAWHUSKA	F2	377
	PRUE	G2	378
	SHIDLER	H2	379
	WOODLAND	G2	380
	WYNONA	H2	381
OTTAWA	AFTON	G2	382
01111,111	COMMERCE	F2	383
	FAIRLAND	F2	384
	MIAMI	D2	385
	PICHER-CARDIN (Closed)	H2	386
	QUAPAW	F2	387
	TURKEY FORD	H2	388
	WYANDOTTE	F2	389
PAWNEE	CLEVELAND	E2	390
111,111,22	JENNINGS	H2	391
	PAWNEE	F2	392
PAYNE	CUSHING	E2	393
1111112	GLENCOE	G2	394
	OAK GROVE	H1	395
	PERKINS-TRYON	E1	396
	RIPLEY	G2	397
	STILLWATER	C1	398
	YALE	F2	399
PITTSBURG	CANADIAN	G2	400
	CROWDER	G2	401
	FRINK-CHAMBERS	G1	402
	HAILEYVILLE	G2	403
	HARTSHORNE	F2	404
	HAYWOOD	H2	405
	INDIANOLA	G2	406
	KIOWA	G1	407
	KREBS	G2	408
	McALESTER	D2	409
	PITTSBURG	G1	410
	QUINTON	F2	411
	SAVANNA	G1	412
	TANNEHILL	H2	413
PONTOTOC	ADA	D1	414
	ALLEN	G2	415
	BYNG	E2	416

County	District	Community Group	Page Number
County PONTOTOC (Continued)	LATTA	F1	417
FONTOTOC (Continued)	PICKETT-CENTER	H2	417
	ROFF	G2	418
	STONEWALL	G2 G2	419
	VANOSS	F2	420
DOTT A WA TOMIE		г2 H2	421
POTTAWATOMIE	ASHER BETHEL	н2 E1	422
	DALE	F1	424
	EARLSBORO	H2	425
	GROVE	G1	426
	MACOMB	G2	427
	MAUD	G2	428
	McLOUD	E1	429
	NORTH ROCK CREEK	F2	430
	PLEASANT GROVE	H2	431
	SHAWNEE	D2	432
	SOUTH ROCK CREEK	G1	433
	TECUMSEH	D2	434
	WANETTE	H2	435
PUSHMATAHA	ALBION	H2	436
	ANTLERS	E2	437
	CLAYTON	G2	438
	MOYERS	H2	439
	NASHOBA	H2	440
	RATTAN	F2	441
	TUSKAHOMA	H2	442
ROGER MILLS	CHEYENNE	G1	443
	HAMMON	H1	444
	LEEDEY	H1	445
	REYDON	H1	446
	SWEETWATER	H2	447
ROGERS	CATOOSA	D1	448
	CHELSEA	F2	449
	CLAREMORE	D1	450
	FOYIL	F2	451
	INOLA	E1	452
	JUSTUS-TIAWAH	F1	453
	OOLOGAH-TALALA	E1	454
	SEQUOYAH	E1	455
	VERDIGRIS	E1	456
SEMINOLE	BOWLEGS	G2	457
	BUTNER	H2	458
	JUSTICE	H2	459
	KONAWA	F2	460
	NEW LIMA	G2	461
	PLEASANT GROVE	H2	462
	SASAKWA	H2	463
	SEMINOLE	E2	464
	STROTHER	G1	465

County	1	District	Community Group	Page Number
SEMINOLE (Continued)	VARNUM		G2	466
SEMINOLE (Continued)	WEWOKA		F2	467
SEQUOYAH	BELFONTE		H2	468
SEQUUIAII	BRUSHY		G2	469
	CENTRAL		F2	470
	GANS		G2	470
	GORE		F2	471
	LIBERTY		G2	472
	MARBLE CITY		H2	473 474
	MOFFETT		G2	474
	MULDROW		E2	475 476
	ROLAND		E2 E2	470
	SALLISAW		D2	477
	VIAN		E2	478 479
STEPHENS	BRAY-DOYLE		G1	480
STEPHENS			G1	
	CENTRAL HIGH COMANCHE		E1	481
				482
	DUNCAN		D1	483
	EMPIRE		F1	484
	GRANDVIEW		H2	485
	MARLOW		E1	486
TDEXA C	VELMA-ALMA		G1	487
TEXAS	GOODWELL		H1	488
	GUYMON		D2	489
	HARDESTY		H2	490
	HOOKER		F2	491
	OPTIMA		H2	492
	STRAIGHT		H1	493
	TEXHOMA		G1	494
	TYRONE		H2	495
TOTAL A MANA	YARBROUGH		H2	496
TILLMAN	DAVIDSON		H2	497
	FREDERICK		F2	498
	GRANDFIELD		G2	499
TILLY GA	TIPTON		G2	500
TULSA	BERRYHILL		E1	501
	BIXBY	,	D1	502
	BROKEN ARROW	,	B1	503
	COLLINSVILLE		D1	504
	GLENPOOL		D1	505
	JENKS		C1	506
	KEYSTONE		G2	507 500
	LIBERTY		F1	508
	OWASSO		C1	509
	SAND SPRINGS		C2	510
	SKIATOOK		D1	511
	SPERRY		E1	512
	TULSA		A2	513
	UNION		B1	514

		Community	Page
County	District	Group	Number
WAGONER	COWETA	D1	515
	OKAY	G2	516
	PORTER CONSOLIDATED	F2	517
	WAGONER	D2	518
WASHINGTON	BARTLESVILLE	C1	519
	CANEY VALLEY	F1	520
	COPAN	G1	521
	DEWEY	E1	522
WASHITA	BURNS FLAT-DILL CITY	F2	523
	CANUTE	G2	524
	CORDELL	F2	525
	SENTINEL	G2	526
	WASHITA HEIGHTS	H1	527
WOODS	ALVA	F1	528
	FREEDOM	H1	529
	WAYNOKA	H1	530
WOODWARD	FORT SUPPLY	H1	531
	MOORELAND	F1	532
	SHARON-MUTUAL	G1	533
	WOODWARD	D1	534



Community				Page
Group	County	District	Book	Number
A2	OKLAHOMA	OKLAHOMA CITY	Volume 2	358
A2	TULSA	TULSA	Volume 2	513
B1	CLEVELAND	MOORE	Volume 1	97
B1	CLEVELAND	NORMAN	Volume 1	99
B1	OKLAHOMA	EDMOND	Volume 2	351
B1	TULSA	BROKEN ARROW	Volume 2	503
B1	TULSA	UNION	Volume 2	514
B2	COMANCHE	LAWTON	Volume 1	112
B2	OKLAHOMA	MIDWEST CITY-DEL CITY	Volume 2	355
B2	OKLAHOMA	PUTNAM CITY	Volume 2	359
C1	CANADIAN	MUSTANG	Volume 1	59
C1	CANADIAN	YUKON	Volume 1	63
C1	PAYNE	STILLWATER	Volume 2	398
C1	TULSA	JENKS	Volume 2	506
C1	TULSA	OWASSO	Volume 2	509
C1	WASHINGTON	BARTLESVILLE	Volume 2	519
C2	GARFIELD	ENID	Volume 1	160
C2	KAY	PONCA CITY	Volume 1	228
C2	MUSKOGEE	MUSKOGEE	Volume 2	326
C2	TULSA	SAND SPRINGS	Volume 2	510
D1	BECKHAM	ELK CITY	Volume 1	27
D1	CANADIAN	PIEDMONT	Volume 1	60
D1	CLEVELAND	NOBLE	Volume 1	98
D1	CREEK	SAPULPA	Volume 1	136
D1	JACKSON	ALTUS	Volume 1	205
D1	LeFLORE	POTEAU	Volume 1	255
D1	MAYES	PRYOR	Volume 2	288
D1	OKLAHOMA	CHOCTAW/NICOMA PARK	Volume 2	347
D1	OKLAHOMA	DEER CREEK	Volume 2	350
D1	OKLAHOMA	HARRAH	Volume 2	352
D1	PONTOTOC	ADA	Volume 2	414
D1	ROGERS	CATOOSA	Volume 2	448
D1	ROGERS	CLAREMORE	Volume 2	450
D1	STEPHENS	DUNCAN	Volume 2	483
D1	TULSA	BIXBY	Volume 2	502
D1	TULSA	COLLINSVILLE	Volume 2	504
D1	TULSA	GLENPOOL	Volume 2	505
D1	TULSA	SKIATOOK	Volume 2	511
D1	WAGONER	COWETA	Volume 2	515
D1	WOODWARD	WOODWARD	Volume 2	534
D2	BRYAN	DURANT	Volume 1	40
D2	CANADIAN	EL RENO	Volume 1	57
D2	CARTER	ARDMORE	Volume 1	64
D2	CHEROKEE	TAHLEQUAH	Volume 1	81
D2	CUSTER	CLINTON	Volume 1	138

Community				Page
Group	County	District	Book	Number
D2	DELAWARE	GROVE	Volume 1	143
D2	GRADY	CHICKASHA	Volume 1	176
D2	LOGAN	GUTHRIE	Volume 2	272
D2	OKLAHOMA	WESTERN HEIGHTS	Volume 2	360
D2	OTTAWA	MIAMI	Volume 2	385
D2	PITTSBURG	McALESTER	Volume 2	409
D2	POTTAWATOMIE	SHAWNEE	Volume 2	432
D2	POTTAWATOMIE	TECUMSEH	Volume 2	434
D2	SEQUOYAH	SALLISAW	Volume 2	478
D2	TEXAS	GUYMON	Volume 2	489
D2	WAGONER	WAGONER	Volume 2	518
E1	CARTER	DICKSON	Volume 1	65
E1	CARTER	LONE GROVE	Volume 1	68
E1	CARTER	PLAINVIEW	Volume 1	69
E1	COMANCHE	CACHE	Volume 1	105
E1	COMANCHE	ELGIN	Volume 1	107
E1	CUSTER	WEATHERFORD	Volume 1	140
E1	GARVIN	LINDSAY	Volume 1	166
E1	GRADY	BRIDGE CREEK	Volume 1	175
E1	GRADY	TUTTLE	Volume 1	183
E1	KINGFISHER	KINGFISHER	Volume 1	233
E1	LATIMER	WILBURTON	Volume 1	243
E1	LINCOLN	CHANDLER	Volume 1	263
E1	LINCOLN	PRAGUE	Volume 1	266
E1	McCLAIN	BLANCHARD	Volume 2	292
E1	McCLAIN	NEWCASTLE	Volume 2	295
E1	McCLAIN	PURCELL	Volume 2	296
E1	MUSKOGEE	FORT GIBSON	Volume 2	323
E1	MUSKOGEE	HILLDALE	Volume 2	325
E1	NOBLE	PERRY	Volume 2	335
E1	NOWATA	NOWATA	Volume 2	336
E1	OKLAHOMA	BETHANY	Volume 2	346
E1	OKLAHOMA	JONES	Volume 2	353
E1	OKMULGEE	MORRIS	Volume 2	364
E1	PAYNE	PERKINS-TRYON	Volume 2	396
E1	POTTAWATOMIE	BETHEL	Volume 2	423
E1	POTTAWATOMIE	McLOUD	Volume 2	429
E1	ROGERS	INOLA	Volume 2	452
E1	ROGERS	OOLOGAH-TALALA	Volume 2	454
E1	ROGERS	SEQUOYAH	Volume 2	455
E1	ROGERS	VERDIGRIS	Volume 2	456
E1	STEPHENS	COMANCHE	Volume 2	482
E1	STEPHENS	MARLOW	Volume 2	486
E1	TULSA	BERRYHILL	Volume 2	501
E1	TULSA	SPERRY	Volume 2	512
E1	WASHINGTON	DEWEY	Volume 2	522
E2	ADAIR	STILWELL	Volume 1	9
E2	ADAIR	WESTVILLE	Volume 1	11

Community				Page
Group	County	District	Book	Number
E2	CADDO	ANADARKO	Volume 1	43
E2	CHOCTAW	HUGO	Volume 1	88
E2	CLEVELAND	LEXINGTON	Volume 1	95
E2	CLEVELAND	LITTLE AXE	Volume 1	96
E2	CRAIG	VINITA	Volume 1	119
E2	CREEK	BRISTOW	Volume 1	123
E2	CREEK	KELLYVILLE	Volume 1	127
E2	CREEK	MANNFORD	Volume 1	130
E2	DELAWARE	JAY	Volume 1	144
E2	GARVIN	PAULS VALLEY	Volume 1	169
E2	HASKELL	STIGLER	Volume 1	197
E2	HUGHES	HOLDENVILLE	Volume 1	201
E2	KAY	BLACKWELL	Volume 1	222
E2	LeFLORE	HEAVENER	Volume 1	248
E2	LeFLORE	SPIRO	Volume 1	257
E2	MARSHALL	KINGSTON	Volume 2	282
E2	MARSHALL	MADILL	Volume 2	283
E2	MAYES	LOCUST GROVE	Volume 2	286
E2	McCURTAIN	BROKEN BOW	Volume 2	300
E2	McCURTAIN	IDABEL	Volume 2	307
E2	McCURTAIN	VALLIANT	Volume 2	310
E2	McINTOSH	CHECOTAH	Volume 2	313
E2	McINTOSH	EUFAULA	Volume 2	314
E2	MURRAY	SULPHUR	Volume 2	320
E2	OKLAHOMA	CROOKED OAK	Volume 2	348
E2	OKMULGEE	BEGGS	Volume 2	361
E2	OKMULGEE	HENRYETTA	Volume 2	363
E2	OKMULGEE	OKMULGEE	Volume 2	365
E2	PAWNEE	CLEVELAND	Volume 2	390
E2	PAYNE	CUSHING	Volume 2	393
E2	PONTOTOC	BYNG	Volume 2	416
E2	PUSHMATAHA	ANTLERS	Volume 2	437
E2	SEMINOLE	SEMINOLE	Volume 2	464
E2	SEQUOYAH	MULDROW	Volume 2	476
E2	SEQUOYAH	ROLAND	Volume 2	477
E2	SEQUOYAH	VIAN	Volume 2	479
F1	BECKHAM	MERRITT	Volume 1	29
F1	BECKHAM	SAYRE	Volume 1	30
F1	CADDO	HINTON	Volume 1	51
F1	COMANCHE	FLETCHER	Volume 1	108
F1	COTTON	WALTERS	Volume 1	116
F1	CREEK	LONE STAR	Volume 1	129
F1	GARFIELD	CHISHOLM	Volume 1	157
F1	GARVIN	ELMORE CITY-PERNELL	Volume 1	165
F1	GARVIN	WYNNEWOOD	Volume 1	172
F1	GRADY	MINCO	Volume 1	179
F1	GRADY	RUSH SPRINGS	Volume 1	182
F1	KINGFISHER	CASHION	Volume 1	230
F1	LINCOLN	MEEKER	Volume 1	265
			voidine 1	200

Community				Page
Group	County	District	Book	Number
F1 •	LINCOLN	WELLSTON	Volume 1	268
F1	MAJOR	FAIRVIEW	Volume 2	280
F1	MAYES	ADAIR	Volume 2	284
F1	McCLAIN	WASHINGTON	Volume 2	297
F1	MURRAY	DAVIS	Volume 2	319
F1	MUSKOGEE	HASKELL	Volume 2	324
F1	MUSKOGEE	OKTAHA	Volume 2	327
F1	OKLAHOMA	OAKDALE	Volume 2	357
F1	OKMULGEE	PRESTON	Volume 2	366
F1	PONTOTOC	LATTA	Volume 2	417
F1	POTTAWATOMIE	DALE	Volume 2	424
F1	ROGERS	JUSTUS-TIAWAH	Volume 2	453
F1	STEPHENS	EMPIRE	Volume 2	484
F1	TULSA	LIBERTY	Volume 2	508
F1	WASHINGTON	CANEY VALLEY	Volume 2	520
F1	WOODS	ALVA	Volume 2	528
F1	WOODWARD	MOORELAND	Volume 2	532
F2	ADAIR	MARYETTA	Volume 1	5
F2 F2	ATOKA	MARTETTA ATOKA	Volume 1 Volume 1	5 16
F2 F2	BLAINE	WATONGA	Volume 1	34
F2 F2	BRYAN	CALERA	Volume 1 Volume 1	34 38
F2 F2	BRYAN	COLBERT	Volume 1	38 39
F2 F2	BRYAN	SILO	Volume 1	39 42
F2 F2	CADDO	BOONE-APACHE	Volume 1	42 45
F2 F2	CADDO	CARNEGIE	Volume 1	43 46
F2 F2	CARTER	HEALDTON	Volume 1	40 67
F2 F2	CARTER	WILSON	Volume 1	71
F2 F2	CHEROKEE	HULBERT	Volume 1	71 75
F2	CHEROKEE	KEYS	Volume 1	75 76
F2	CHEROKEE	WOODALL	Volume 1	83
F2	COAL	COALGATE	Volume 1	101
F2	CRAIG	KETCHUM	Volume 1	118
F2	CREEK	DRUMRIGHT	Volume 1	125
F2	CREEK	MOUNDS	Volume 1	132
F2	DELAWARE	COLCORD	Volume 1	142
F2	DELAWARE	KANSAS	Volume 1	145
F2	GARFIELD	PIONEER-PLEASANT VALE	Volume 1	163
F2	GARVIN	STRATFORD	Volume 1	170
F2	GREER	MANGUM	Volume 1	190
F2	HARMON	HOLLIS	Volume 1 Volume 1	191
F2	JOHNSTON	TISHOMINGO	Volume 1 Volume 1	220
F2	KAY	NEWKIRK	Volume 1 Volume 1	226
F2	KAY	TONKAWA	Volume 1	229
F2	KINGFISHER	HENNESSEY	Volume 1	232
F2	KIOWA	HOBART	Volume 1	236
F2	KIOWA	SNYDER	Volume 1	239
F2	LeFLORE	PANAMA	Volume 1	253
F2	LeFLORE	POCOLA	Volume 1	254
F2	LeFLORE	TALIHINA	Volume 1	258
• <i>-</i>	231 20102		, ordine 1	230

Community				Page
Group	County	District	Book	Number
F2 •	LeFLORE	WISTER	Volume 1	260
F2	LINCOLN	STROUD	Volume 1	267
F2	LOGAN	CRESCENT	Volume 2	271
F2	LOVE	MARIETTA	Volume 2	275
F2	MAYES	CHOUTEAU-MAZIE	Volume 2	285
F2	MAYES	SALINA	Volume 2	289
F2	McCLAIN	DIBBLE	Volume 2	294
F2	McCURTAIN	HAWORTH	Volume 2	305
F2	MUSKOGEE	PORUM	Volume 2	328
F2	MUSKOGEE	WARNER	Volume 2	330
F2	NOBLE	MORRISON	Volume 2	334
F2	NOWATA	OKLAHOMA UNION	Volume 2	337
F2	OKFUSKEE	OKEMAH	Volume 2	343
F2	OKLAHOMA	LUTHER	Volume 2	354
F2	OKLAHOMA	MILLWOOD	Volume 2	356
F2	OSAGE	HOMINY	Volume 2	374
F2	OSAGE	PAWHUSKA	Volume 2	377
F2	OTTAWA	COMMERCE	Volume 2	383
F2	OTTAWA	FAIRLAND	Volume 2	384
F2	OTTAWA	QUAPAW	Volume 2	387
F2	OTTAWA	WYANDOTTE	Volume 2	389
F2	PAWNEE	PAWNEE	Volume 2	392
F2	PAYNE	YALE	Volume 2	399
F2	PITTSBURG	HARTSHORNE	Volume 2	404
F2	PITTSBURG	QUINTON	Volume 2	411
F2	PONTOTOC	VANOSS	Volume 2	421
F2	POTTAWATOMIE	NORTH ROCK CREEK	Volume 2	430
F2	PUSHMATAHA	RATTAN	Volume 2	441
F2	ROGERS	CHELSEA	Volume 2	449
F2	ROGERS	FOYIL	Volume 2	451
F2	SEMINOLE	KONAWA	Volume 2	460
F2	SEMINOLE	WEWOKA	Volume 2	467
F2	SEQUOYAH	CENTRAL	Volume 2	470
F2	SEQUOYAH	GORE	Volume 2	472
F2	TEXAS	HOOKER	Volume 2	491
F2	TILLMAN	FREDERICK	Volume 2	498
F2	WAGONER	PORTER CONSOLIDATED	Volume 2	517
F2	WASHITA	BURNS FLAT-DILL CITY	Volume 2	523
F2	WASHITA	CORDELL	Volume 2	525
G1	ALFALFA	CHEROKEE	Volume 1	14
G1	BEAVER	BEAVER	Volume 1	24
G1	BECKHAM	ERICK	Volume 1	28
G1	BLAINE	OKEENE	Volume 1	33
G1	CANADIAN	UNION CITY	Volume 1	62
G1	COMANCHE	CHATTANOOGA	Volume 1	106
G1	COMANCHE	FLOWER MOUND	Volume 1	109
G1	COMANCHE	INDIAHOMA	Volume 1	111
G1	COMANCHE	STERLING	Volume 1	113
G1	CRAIG	WELCH	Volume 1	120

Community				Page
Group	County	District	Book	Number
G1	CREEK	KIEFER	Volume 1	128
G1	CUSTER	ARAPAHO-BUTLER	Volume 1	137
G1	CUSTER	THOMAS-FAY-CUSTER	Volume 1	139
G1	DEWEY	VICI	Volume 1	152
G1	ELLIS	SHATTUCK	Volume 1	156
G1	GARFIELD	DRUMMOND	Volume 1	159
G1	GARFIELD	GARBER	Volume 1	161
G1	GARFIELD	KREMLIN-HILLSDALE	Volume 1	162
G1	GARFIELD	WAUKOMIS	Volume 1	164
G1	GRADY	AMBER-POCASSET	Volume 1	174
G1	GRADY	PIONEER	Volume 1	181
G1	GRANT	POND CREEK-HUNTER	Volume 1	187
G1	HARPER	BUFFALO	Volume 1	192
G1	HARPER	LAVERNE	Volume 1	193
G1	HUGHES	MOSS	Volume 1	202
G1	JACKSON	BLAIR	Volume 1	206
G1	JACKSON	NAVAJO	Volume 1	209
G1	KINGFISHER	OKARCHE	Volume 1	235
G1	LATIMER	PANOLA	Volume 1	241
G1	MAJOR	CIMARRON	Volume 2	279
G1	MAJOR	RINGWOOD	Volume 2	281
G1	MAYES	OSAGE	Volume 2	287
G1	OKMULGEE	TWIN HILLS	Volume 2	368
G1	OSAGE	ANDERSON	Volume 2	370
G1	OSAGE	BARNSDALL	Volume 2	372
G1	PITTSBURG	FRINK-CHAMBERS	Volume 2	402
G1	PITTSBURG	KIOWA	Volume 2	407
G1	PITTSBURG	PITTSBURG	Volume 2	410
G1	PITTSBURG	SAVANNA	Volume 2	412
G1	POTTAWATOMIE	GROVE	Volume 2	426
G1	POTTAWATOMIE	SOUTH ROCK CREEK	Volume 2	433
G1	ROGER MILLS	CHEYENNE	Volume 2	443
G1	SEMINOLE	STROTHER	Volume 2	465
G1	STEPHENS	BRAY-DOYLE	Volume 2	480
G1	STEPHENS	CENTRAL HIGH	Volume 2	481
G1	STEPHENS	VELMA-ALMA	Volume 2	487
G1	TEXAS	TEXHOMA	Volume 2	494
G1	WASHINGTON	COPAN	Volume 2	521
G1	WOODWARD	SHARON-MUTUAL	Volume 2	533
G2	ADAIR	WATTS	Volume 1	10
G2	ADAIR	ZION	Volume 1	12
G2	ALFALFA	TIMBERLAKE	Volume 1	15
G2	ATOKA	CANEY	Volume 1	17
G2	ATOKA	TUSHKA	Volume 1	22
G2	BEAVER	TURPIN	Volume 1	26
G2	BLAINE	CANTON	Volume 1	31
G2	BLAINE	GEARY	Volume 1	32
G2	BRYAN	ACHILLE	Volume 1	35
G2	BRYAN	BENNINGTON	Volume 1	36

Community				Page
Group	County	District	Book	Number
G2	BRYAN	CADDO	Volume 1	37
G2	BRYAN	ROCK CREEK	Volume 1	41
G2	CADDO	BINGER-ONEY	Volume 1	44
G2	CADDO	CEMENT	Volume 1	47
G2	CADDO	CYRIL	Volume 1	48
G2	CADDO	FORT COBB-BROXTON	Volume 1	49
G2	CADDO	HYDRO-EAKLY	Volume 1	52
G2	CANADIAN	CALUMET	Volume 1	55
G2	CARTER	FOX	Volume 1	66
G2	CARTER	ZANEIS	Volume 1	72
G2	CHEROKEE	BRIGGS	Volume 1	73
G2	CHEROKEE	GRAND VIEW	Volume 1	74
G2	CHEROKEE	TENKILLER	Volume 1	82
G2	CHOCTAW	BOSWELL	Volume 1	84
G2	CHOCTAW	FORT TOWSON	Volume 1	85
G2	CHOCTAW	SOPER	Volume 1	89
G2	CIMARRON	BOISE CITY	Volume 1	91
G2	COAL	TUPELO	Volume 1	103
G2	COMANCHE	BISHOP	Volume 1	104
G2	COMANCHE	GERONIMO	Volume 1	110
G2	CREEK	ALLEN-BOWDEN	Volume 1	122
G2	CREEK	DEPEW	Volume 1	124
G2	CREEK	OILTON	Volume 1	133
G2	CREEK	OLIVE	Volume 1	134
G2	DELAWARE	MOSELEY	Volume 1	148
G2	DELAWARE	OAKS-MISSION	Volume 1	149
G2	DEWEY	SEILING	Volume 1	150
G2	GARFIELD	COVINGTON-DOUGLAS	Volume 1	158
G2	GARVIN	MAYSVILLE	Volume 1	167
G2	GARVIN	PAOLI	Volume 1	168
G2	GARVIN	WHITEBEAD	Volume 1	171
G2	GRADY	ALEX	Volume 1	173
G2	GRADY	NINNEKAH	Volume 1	180
G2	GRADY	VERDEN	Volume 1	184
G2	HASKELL	KEOTA	Volume 1	194
G2	HASKELL	McCURTAIN	Volume 1	196
G2	HUGHES	STUART	Volume 1	203
G2	HUGHES	WETUMKA	Volume 1	204
G2	JEFFERSON	RINGLING	Volume 1	211
G2	JEFFERSON	WAURIKA	Volume 1	214
G2	LeFLORE	ARKOMA	Volume 1	244
G2	LeFLORE	CAMERON	Volume 1	246
G2	LeFLORE	HODGEN	Volume 1	249
G2	LeFLORE	HOWE	Volume 1	250
G2	LINCOLN	AGRA	Volume 1	261
G2	LINCOLN	DAVENPORT	Volume 1	264
G2	LOGAN	COYLE	Volume 2	270
G2	LOVE	THACKERVILLE	Volume 2	276
G2	LOVE	TURNER	Volume 2	277
G2 G2	McCLAIN	WAYNE	Volume 2	298
02	MCCL/MIN	**********	Volume 2	270

Community				Page
Group	County	District	Book	Number
G2	McCURTAIN	DENISON	Volume 2	301
G2	McCURTAIN	LUKFATA	Volume 2	308
G2	McCURTAIN	SMITHVILLE	Volume 2	309
G2	McCURTAIN	WRIGHT CITY	Volume 2	312
G2	MUSKOGEE	WEBBERS FALLS	Volume 2	331
G2	NOBLE	FRONTIER	Volume 2	333
G2	NOWATA	SOUTH COFFEYVILLE	Volume 2	338
G2	OKFUSKEE	WELEETKA	Volume 2	345
G2	OKLAHOMA	CRUTCHO	Volume 2	349
G2	OKMULGEE	DEWAR	Volume 2	362
G2	OKMULGEE	WILSON	Volume 2	369
G2	OSAGE	PRUE	Volume 2	378
G2	OSAGE	WOODLAND	Volume 2	380
G2	OTTAWA	AFTON	Volume 2	382
G2	PAYNE	GLENCOE	Volume 2	394
G2	PAYNE	RIPLEY	Volume 2	397
G2	PITTSBURG	CANADIAN	Volume 2	400
G2	PITTSBURG	CROWDER	Volume 2	401
G2	PITTSBURG	HAILEYVILLE	Volume 2	403
G2	PITTSBURG	INDIANOLA	Volume 2	406
G2	PITTSBURG	KREBS	Volume 2	408
G2	PONTOTOC	ALLEN	Volume 2	415
G2	PONTOTOC	ROFF	Volume 2	419
G2	PONTOTOC	STONEWALL	Volume 2	420
G2	POTTAWATOMIE	MACOMB	Volume 2	427
G2	POTTAWATOMIE	MAUD	Volume 2	428
G2	PUSHMATAHA	CLAYTON	Volume 2	438
G2	SEMINOLE	BOWLEGS	Volume 2	457
G2	SEMINOLE	NEW LIMA	Volume 2	461
G2	SEMINOLE	VARNUM	Volume 2	466
G2	SEQUOYAH	BRUSHY	Volume 2	469
G2	SEQUOYAH	GANS	Volume 2	471
G2	SEQUOYAH	LIBERTY	Volume 2	473
G2	SEQUOYAH	MOFFETT	Volume 2	475
G2	TILLMAN	GRANDFIELD	Volume 2	499
G2	TILLMAN	TIPTON	Volume 2	500
G2	TULSA	KEYSTONE	Volume 2	507
G2	WAGONER	OKAY	Volume 2	516
G2	WASHITA	CANUTE	Volume 2	524
G2	WASHITA	SENTINEL	Volume 2	526
H1	ALFALFA	BURLINGTON	Volume 1	13
H1	BEAVER	BALKO	Volume 1	23
H1	BEAVER	FORGAN	Volume 1	25
H1	CANADIAN	BANNER	Volume 1	54
H1	CANADIAN	MAPLE	Volume 1	58
H1	CIMARRON	KEYES	Volume 1	93
H1	CLEVELAND	ROBIN HILL	Volume 1	100
H1	COTTON	BIG PASTURE	Volume 1	114
H1	CREEK	PRETTY WATER	Volume 1	135

Community				Page
Group	County	District	Book	Number
H1 •	DELAWARE	CLEORA	Volume 1	141
H1	ELLIS	ARNETT	Volume 1	153
H1	GRADY	FRIEND	Volume 1	177
H1	GRADY	MIDDLEBERG	Volume 1	178
H1	GRANT	DEER CREEK-LAMONT	Volume 1	185
H1	GRANT	MEDFORD	Volume 1	186
H1	GRANT	WAKITA	Volume 1	188
H1	GREER	GRANITE	Volume 1	189
H1	KAY	KAW CITY (Closed)	Volume 1	224
H1	KAY	KILDARE	Volume 1	225
H1	LOGAN	MULHALL-ORLANDO	Volume 2	273
H1	MAJOR	ALINE-CLEO	Volume 2	278
H1	OKFUSKEE	GRAHAM	Volume 2	341
H1	OSAGE	McCORD	Volume 2	375
H1	PAYNE	OAK GROVE	Volume 2	395
H1	ROGER MILLS	HAMMON	Volume 2	444
H1	ROGER MILLS	LEEDEY	Volume 2	445
H1	ROGER MILLS	REYDON	Volume 2	446
H1	TEXAS	GOODWELL	Volume 2	488
H1	TEXAS	STRAIGHT	Volume 2	493
H1	WASHITA	WASHITA HEIGHTS	Volume 2	527
H1	WOODS	FREEDOM	Volume 2	529
H1	WOODS	WAYNOKA	Volume 2	530
H1	WOODWARD	FORT SUPPLY	Volume 2	531
Н2	ADAIR	BELL	Volume 1	1
H2	ADAIR	CAVE SPRINGS	Volume 1	2
H2	ADAIR	DAHLONEGAH	Volume 1	3
H2	ADAIR	GREASY	Volume 1	4
H2	ADAIR	PEAVINE	Volume 1	6
H2	ADAIR	ROCKY MOUNTAIN	Volume 1	7
H2	ADAIR	SKELLY	Volume 1	8
H2	ATOKA	FARRIS	Volume 1	18
H2	ATOKA	HARMONY	Volume 1	19
H2	ATOKA	LANE	Volume 1	20
H2	ATOKA	STRINGTOWN	Volume 1	21
H2	CADDO	GRACEMONT	Volume 1	50
H2	CADDO	LOOKEBA SICKLES	Volume 1	53
H2	CANADIAN	DARLINGTON	Volume 1	56
H2	CANADIAN	RIVERSIDE	Volume 1	61
H2	CARTER	SPRINGER	Volume 1	70
H2	CHEROKEE	LOWREY	Volume 1	77
H2	CHEROKEE	NORWOOD	Volume 1	78
H2	CHEROKEE	PEGGS	Volume 1	79
H2	CHEROKEE	SHADY GROVE	Volume 1	80
H2	CHOCTAW	GOODLAND	Volume 1	86
H2	CHOCTAW	GRANT	Volume 1	87
H2	CHOCTAW	SWINK	Volume 1	90
H2	CIMARRON	FELT	Volume 1	92
H2	CIMARRON	PLAINVIEW	Volume 1	94

Community				Page
Group	County	District	Book	Number
H2	COAL	COTTONWOOD	Volume 1	102
H2	COTTON	TEMPLE	Volume 1	115
H2	CRAIG	BLUEJACKET	Volume 1	117
H2	CRAIG	WHITE OAK	Volume 1	121
H2	CREEK	GYPSY	Volume 1	126
H2	CREEK	MILFAY	Volume 1	131
H2	DELAWARE	KENWOOD	Volume 1	146
H2	DELAWARE	LEACH	Volume 1	147
H2	DEWEY	TALOGA	Volume 1	151
H2	ELLIS	FARGO	Volume 1	154
H2	ELLIS	GAGE	Volume 1	155
H2	HASKELL	KINTA	Volume 1	195
H2	HASKELL	WHITEFIELD	Volume 1	198
H2	HUGHES	CALVIN	Volume 1	199
H2	HUGHES	DUSTIN	Volume 1	200
H2	JACKSON	DUKE	Volume 1	207
H2	JACKSON	ELDORADO	Volume 1	208
H2	JACKSON	OLUSTEE	Volume 1	210
H2	JEFFERSON	RYAN	Volume 1	212
H2	JEFFERSON	TERRAL	Volume 1	213
H2	JOHNSTON	COLEMAN	Volume 1	215
H2	JOHNSTON	MANNSVILLE	Volume 1	216
H2	JOHNSTON	MILBURN	Volume 1	217
H2	JOHNSTON	MILL CREEK	Volume 1	218
H2	JOHNSTON	RAVIA	Volume 1	219
H2	JOHNSTON	WAPANUCKA	Volume 1	221
H2	KAY	BRAMAN	Volume 1	223
H2	KAY	PECKHAM	Volume 1	227
H2	KINGFISHER	DOVER	Volume 1	231
H2	KINGFISHER	LOMEGA	Volume 1	234
H2	KIOWA	LONE WOLF	Volume 1	237
H2	KIOWA	MOUNTAIN VIEW-GOTEBO	Volume 1	238
H2	LATIMER	BUFFALO VALLEY	Volume 1	240
H2	LATIMER	RED OAK	Volume 1	242
H2	LeFLORE	BOKOSHE	Volume 1	245
H2	LeFLORE	FANSHAWE	Volume 1	247
H2	LeFLORE	LeFLORE	Volume 1	251
H2	LeFLORE	MONROE	Volume 1	252
H2	LeFLORE	SHADY POINT	Volume 1	256
H2	LeFLORE	WHITESBORO	Volume 1	259
H2	LINCOLN	CARNEY	Volume 1	262
H2	LINCOLN	WHITE ROCK	Volume 1	269
H2	LOVE	GREENVILLE	Volume 2	274
H2	MAYES	SPAVINAW	Volume 2	290
H2	MAYES	WICKLIFFE	Volume 2	291
H2	McCLAIN	BYARS	Volume 2	293
H2	McCURTAIN M. CURTAIN	BATTIEST	Volume 2	299
H2	McCURTAIN M. CURTAIN	EAGLETOWN	Volume 2	302
H2	McCURTAIN	FOREST GROVE	Volume 2	303
H2	McCURTAIN	GLOVER	Volume 2	304

Community				Page
Group	County	District	Book	Number
H2	McCURTAIN	HOLLY CREEK	Volume 2	306
H2	McCURTAIN	WATSON	Volume 2	311
H2	McINTOSH	HANNA	Volume 2	315
H2	McINTOSH	MIDWAY	Volume 2	316
H2	McINTOSH	RYAL	Volume 2	317
H2	McINTOSH	STIDHAM	Volume 2	318
H2	MUSKOGEE	BOYNTON-MOTON	Volume 2	321
H2	MUSKOGEE	BRAGGS	Volume 2	322
H2	MUSKOGEE	WAINWRIGHT	Volume 2	329
H2	NOBLE	BILLINGS	Volume 2	332
H2	OKFUSKEE	BEARDEN	Volume 2	339
H2	OKFUSKEE	BOLEY	Volume 2	340
H2	OKFUSKEE	MASON	Volume 2	342
H2	OKFUSKEE	PADEN	Volume 2	344
H2	OKMULGEE	SCHULTER	Volume 2	367
H2	OSAGE	AVANT	Volume 2	371
H2	OSAGE	BOWRING	Volume 2	373
H2	OSAGE	OSAGE HILLS	Volume 2	376
H2	OSAGE	SHIDLER	Volume 2	379
H2	OSAGE	WYNONA	Volume 2	381
H2	OTTAWA	PICHER-CARDIN (Closed)	Volume 2	386
H2	OTTAWA	TURKEY FORD	Volume 2	388
H2	PAWNEE	JENNINGS	Volume 2	391
H2	PITTSBURG	HAYWOOD	Volume 2	405
H2	PITTSBURG	TANNEHILL	Volume 2	413
H2	PONTOTOC	PICKETT-CENTER	Volume 2	418
H2	POTTAWATOMIE	ASHER	Volume 2	422
H2	POTTAWATOMIE	EARLSBORO	Volume 2	425
H2	POTTAWATOMIE	PLEASANT GROVE	Volume 2	431
H2	POTTAWATOMIE	WANETTE	Volume 2	435
H2	PUSHMATAHA	ALBION	Volume 2	436
H2	PUSHMATAHA	MOYERS	Volume 2	439
H2	PUSHMATAHA	NASHOBA	Volume 2	440
H2	PUSHMATAHA	TUSKAHOMA	Volume 2	442
H2	ROGER MILLS	SWEETWATER	Volume 2	447
H2	SEMINOLE	BUTNER	Volume 2	458
H2	SEMINOLE	JUSTICE	Volume 2	459
H2	SEMINOLE	PLEASANT GROVE	Volume 2	462
H2	SEMINOLE	SASAKWA	Volume 2	463
H2	SEQUOYAH	BELFONTE	Volume 2	468
H2	SEQUOYAH	MARBLE CITY	Volume 2	474
H2	STEPHENS	GRANDVIEW	Volume 2	485
H2	TEXAS	HARDESTY	Volume 2	490
H2	TEXAS	OPTIMA	Volume 2	492
H2	TEXAS	TYRONE	Volume 2	495
H2	TEXAS	YARBROUGH	Volume 2	496
H2	TILLMAN	DAVIDSON	Volume 2	497

APPENDIX C

Breakdown of Oklahoma Cost Accounting System (OCAS) Codes Included in each of the ALL FUNDS Expenditure Areas

1) INSTRUCTION INSTRUCTION (1000 Series)

2) STUDENT SUPPORT SUPPORT SERVICES (2000 Series)

SUPPORT SERVICES - STUDENTS (2100)

3) INSTR. SUPPORT SUPPORT SERVICES (2000 Series)

SUPPORT SERVICES - INSTRUCTIONAL STAFF (2200)

4) **DISTRICT ADMI**N. SUPPORT SERVICES (2000 Series)

SUPPORT SERVICES - GENERAL ADMINISTRATION (2300)

5) SCHOOL ADMIN. SUPPORT SERVICES (2000 Series)

SUPPORT SERVICES - SCHOOL ADMINISTRATION (2400)

6) DISTRICT SUPPORT SUPPORT SERVICES (2000 Series)

CENTRAL SERVICES (2500)

OPERATION AND MAINTENANCE OF PLANT SERVICES (2600)

STUDENT TRANSPORTATION SERVICES (2700)

7) **DEBT SERVICE** OTHER USES (5000 Series)

DEBT SERVICE (5100)

8) OTHER OPERATION OF NON-INSTRUCTIONAL SERVICES (3000 Series)

CHILD NUTRITION PROGRAMS OPERATIONS (3100)

ENTERPRISE OPERATIONS (3200)

COMMUNITY SERVICES OPERATIONS (3300)

FACILITIES ACQUISITION AND CONSTR. SERVICES (4000 Series)

LAND ACQUISITION SERVICES (4200)

LAND IMPROVEMENT SERVICES (4300)

ARCHITECTURE AND ENGINEERING SERVICES (4400)

EDUCATIONAL SPECIFICATION DEVELOPMENT SERVICES (4500)

BUILDING ACQUISITION AND CONSTRUCTION SERVICES (4600)

BUILDING IMPROVEMENT SERVICES (4700)

OTHER USES (7000 Series)

SCHOLARSHIPS (7100)

STUDENT AID (7200)

STAFF AWARDS (7300)

WORKER'S COMPENSATION CLAIMS (7400)

TORT LIABILITY CLAIMS (7500)

MEDICAL CARE CLAIMS (7600)

FLEX BENEFITS (7700)

LONG-TERM DISABILITY (LTD) CLAIMS (7800)

OTHER USES (7900)